

PLANNING & ZONING COMMISSION

TO: City of Peoria Planning & Zoning Commission

FROM: Development Review Board (Prepared by Leah Allison)

DATE: March 3, 2022 **CASE NO**: PZ 728-2022

REQUEST: Hold a Public Hearing and forward a recommendation to City Council on the request of Father Patrick

Henehan of St Jude Roman Catholic Congregation of Peoria to amend existing Special Use Ordinance No. 9,126, as amended, in a Class R-3 (Single Family Residential) for Church Facilities to Rebuild the Sanctuary Building and New Bell Tower for the property located at 10811 N Knoxville Ave (Parcel

Identification Nos. 09-29-177-002 and 09-29-326-001), Peoria, IL (Council District 5)

SUMMARY OF PROPOSAL & REQUESTED WAIVERS

Father Henehan of St Jude Church is seeking to amend to the existing Special Use to allow for a rebuild of the sanctuary building and to construct a bell tower. Site details are further described below:

Development Item	Applicant Proposal	Applicant Waiver Request & Justification	DRB Comment
Parking	617 regular spaces plus 16 handicap accessible spaces.	None	None
Mechanical & Utility Screening	No changes to existing screening	None	None
Landscaping	Compliant landscaping plan to be provided with building permit application.	None	None
Signs	None proposed	None	None
Exterior Lighting	No changes to existing lighting	None	None
Building	Demolish the existing 20,290 sq. ft. sanctuary building and replace with a 19,600 sq. ft. new building.	None	None
Building Setback	56 feet from the property line along Knoxville Ave and 131 feet from the property line along Wilhelm Rd.	None	In compliance
Building Height	Sanctuary building height of 50 feet measured to the roof line plus 8 feet measured to the cross at the ridge of the roof.	Waiver to increase the maximum building height from 35 feet to 58 feet measured to include the cross at the ridge of the roof.	Staff does not object due to Northwoods Community Church on Wilhelm Rd and Northminster Presbyterian Church on Knoxville Ave having similar building heights.
Accessory Structure	A 65 foot tall bell tower with an 8 foot tall cross on top. The base of the tower dimensions are 20 ft x 20 ft.	Waiver to increase the maximum height of an accessory structure from 14 feet to 73 feet measured to include the cross at the top.	Staff does not object due to the Northminster Presbyterian Church steeple height of approximately 80 feet.

Development Item	Applicant Proposal	Applicant Waiver Request & Justification	DRB Comment
Sidewalk/Shared Use Path Connectivity	5-foot wide sidewalk along portion of Wilhelm Rd	Waiver to eliminate sidewalks along Knoxville Ave and remainder of Wilhelm Rd	5-ft wide sidewalk is required along Wilhelm Rd and 10-ft wide shared-use path is required along Knoxville Ave.
Access & Circulation	No changes to existing access from Wilhelm Rd or Dana Rd.	None	None

BACKGROUND

Property Characteristics

The subject property contains 18 acres of land and is currently developed with a church building and school. The property is zoned Class R-3 (Single Family Residential) and surrounded by Class R-3 (Single Family Residential) zoning to the north and west, O-2 (Exclusive Office Park) and C-2 (Large Scale Commercial) to the south, and R-2 (Single Family Residential) zoning to the east.

History

In 1972, this property was granted a Special Use permit to establish the church facility. Since then, several amendments to the special use have been approved to allow for building additions, signage, and adding property along with additional school buildings, parking lot expansion, and recreational fields.

Date	Zoning	
1931 - 1958	Not within the City Limits	
1958 - 1963	Not within the City Limits	
1963 - 1990	Not within the City Limits	
1990 - Present	R3 (Single-Family Residential)	

DEVELOPMENT REVIEW BOARD ANALYSIS

The DRB examines each application against the appropriate standards found in the Code of the City of Peoria and/or in case law.

Standard for Special Use	Standard Met per DRB Review	DRB Condition Request & Justification
No detriment to public health, safety, or general welfare	Yes	None
No injury to other property or diminish property values	Yes	None
No impediment to orderly development	Yes	None
Provides adequate facilities	Yes	None
Ingress/Egress measures designed to minimize traffic congestion	Yes	None
Not contrary to the objectives of adopted plans	Yes	None
If a public use/service, then a public benefit	N/A	N/A
Conforms to all district regulations	No	Waivers requested to exceed the maximum building height and eliminate sidewalks
Comprehensive Plan Critical Success Factors	Grow Employers and Jobs	N/A
City Council Strategic Plan Goals	Smart Population Growth	N/A

DEVELOPMENT REVIEW BOARD RECOMMENDATION

The Development Review Board recommends APPROVAL of the request subject to the following conditions and waiver:

- 1) Provide a landscape plan in compliance with the Unified Development Code prior to issuance of a building permit.
- 2) Construct a 5-foot wide sidewalk within the right-of-way of Wilhelm Rd and a 10-foot wide shared-use path placed within an easement along Knoxville Ave.
- 3) Waiver to increase the sanctuary's maximum building height from 35 feet to 58 feet measured to include the cross at the ridge of the roof.
- 4) Waiver to increase the bell tower's maximum height from 14 feet to 73 feet measured to include the cross at the top.

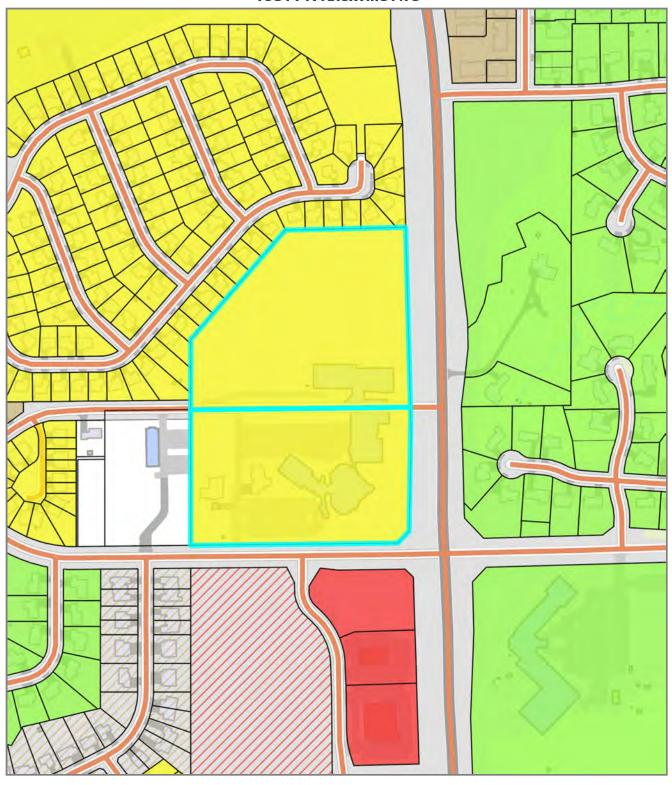
Staff's recommendation does not include a waiver for the sidewalk along Wilhelm or the multi-use path along Knoxville Ave. The sidewalk and multi-use path align with the City's Complete Streets Policy and implements the Master Bicycle Plan (adopted 2015) and Thoroughfare Plan (adopted 2020). Constructing these pedestrian paths eliminates a gap in connectivity and provides a more complete bike/walk path from the riverfront northward through the city and beyond.

NOTE: If a City Code Requirement is not listed as a waiver, then it is a required component of the development. The applicant is responsible for meetings all applicable code requirements through all phases of the development.

ATTACHMENTS

- 1. Surrounding Zoning
- 2. Aerial Photo
- 3. Site Plan Documents
- 4. Master Bicycle Plan Map
- 5. Photos

10811 N Knoxville Ave





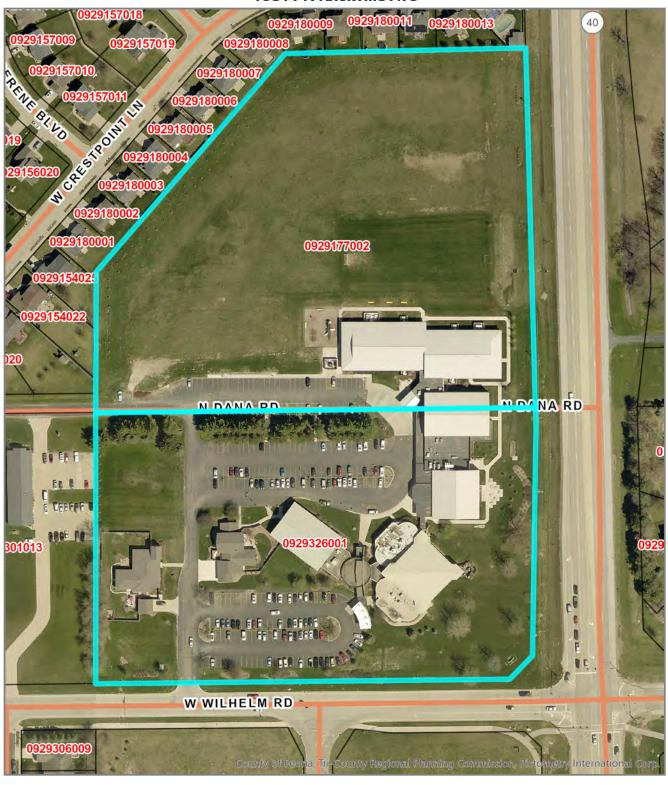
Disclaimer: Data is provided 'as is' without warranty or any representation of accuracy, timeliness or completeness. The burden for determining fitness for, or the appropriateness for use, rests solely on the requester. The requester acknowledges and accepts the limitations of the Data, including the fact that the Data is in a constant state of maintenance. This website is NOT intended to be used for legal litigation or boundary disputes and is informational only. - Peoria County GIS Division

Map Scale

1 inch = 333 feet

2/1C/2022

10811 N Knoxville Ave






Disclaimer: Data is provided 'as is' without warranty or any representation of accuracy, timeliness or completeness. The burden for determining fitness for, or the appropriateness for use, rests solely on the requester. The requester acknowledges and accepts the limitations of the Data, including the fact that the Data is in a constant state of maintenance. This website is NOT intended to be used for legal litigation or boundary disputes and is informational only. - Peoria County GIS Division

Map Scale

1 inch = 167 feet

2/10/2022



NEW BUILDING ADDITION

19,600 SF \pm

= 254 SPACES

= 244 SPACES

= 241 SPACES

= 10 SPACES

PARKING

TOTAL EXISTING SPACES REGULAR SPACES

REGULAR SPACES

= 10 SPACES ACCESSIBLE SPACES = 251 SPACES TOTAL PROPOSED SPACES

ACCESSIBLE SPACES

LIGHTING

EXISTING LIGHTING SHALL REMAIN

NEW LIGHTING WILL NOT EXCEED 3 FOOT CANDLES AT PROPERTY LINE

SCALE: 1" = 30'

SITE LAYOUT EXHIBIT

SCALE: 1" = 30'

DRAWN

SCALE

CHECKED

SDK

DATE 02-24-2021

1" = 30'

McCRERY ARCHITECTS ST. JUDE CATHOLIC CHURCH PEORIA, IL 61615

PRELIMINARY ONLY NOT FOR CONSTRUCTION

PROJECT NO. 21-558 SHEET 2 OF 2 DRAWING NO.



LEGEND

— · · · — - FLOW LINE

627.1') — RECORD DIMENSION

■ — EXIST. SURVEY MONUMENT

⊗ — EXIST. WATER VALVE

— OHE — EXIST. OVERHEAD UTILITY LINE

□ - EXIST. TELEPHONE PEDESTAL
 □ - EXIST. LIGHT
 □ - EXIST. UTILITY POLE

- EXIST. UTILITY POLE
- EXIST. GUY WIRE
- EXIST. HAND HOLE

- EXIST. SIGN
- EXIST. FIRE HYDRANT
- EXIST. WATER METER
- EXIST. MANHOLE

8"

- EXIST. DECIDUOUS TREE

EXIST. CONIFEROUS TREE

(E) — **EXISTING**P.C.C. — **PORTLAND**

P.C.C. — PORTLAND CEMENT CONCRETE

CONC — CONCRETE

HMA — HOT MIX ASPHALT

SW — SIDEWALK
LS — LANDSCAPE

NUMBER OF PARKING SPACES

0' 60'

SCALE: 1" = 60'

OVERALL EXISTING SITE EXHIBIT

PRELIMINARY ONLY NOT FOR CONSTRUCTION

M 590 Per

MOHR & KERR ENGINEERING & LAND SURVEYING, P.C. 5901 N. Prospect Road, Suite 6B Peoria, Illinois 61614 Fax: (309) 692-8501 Professional Design Firm #184.005091

 McCRERY ARCHITECTS ST. JUDE CATHOLIC CHURCH PEORIA, IL 61615

ZONING

LOT AREA

SETBACKS

FRONT

SIDES

REAR

LOT

ADJACENT USES

R3 AND ARE RESIDENTIAL USE

ZONED R2 AND ARE RESIDENTIAL USE

ZONED C2 AND IS A VACANT LOT.

ZONED O2 AND IS A VACANT LOT.

= 25'

= 5'

= 25'

ZONED R-3, SINGLE-FAMILY RESIDENCE DISTRICT

NORTH AND NORTHWEST ADJACENT PROPERTIES ARE ZONED

WEST ADJACENT PROPERTY IS IN THE CITY OF DUNLAP

EAST ADJACENT PROPERTIES ACROSS KNOXVILLE RD. ARE

SOUTHEAST ADJACENT PROPERTY ACROSS WILHELM RD. IS

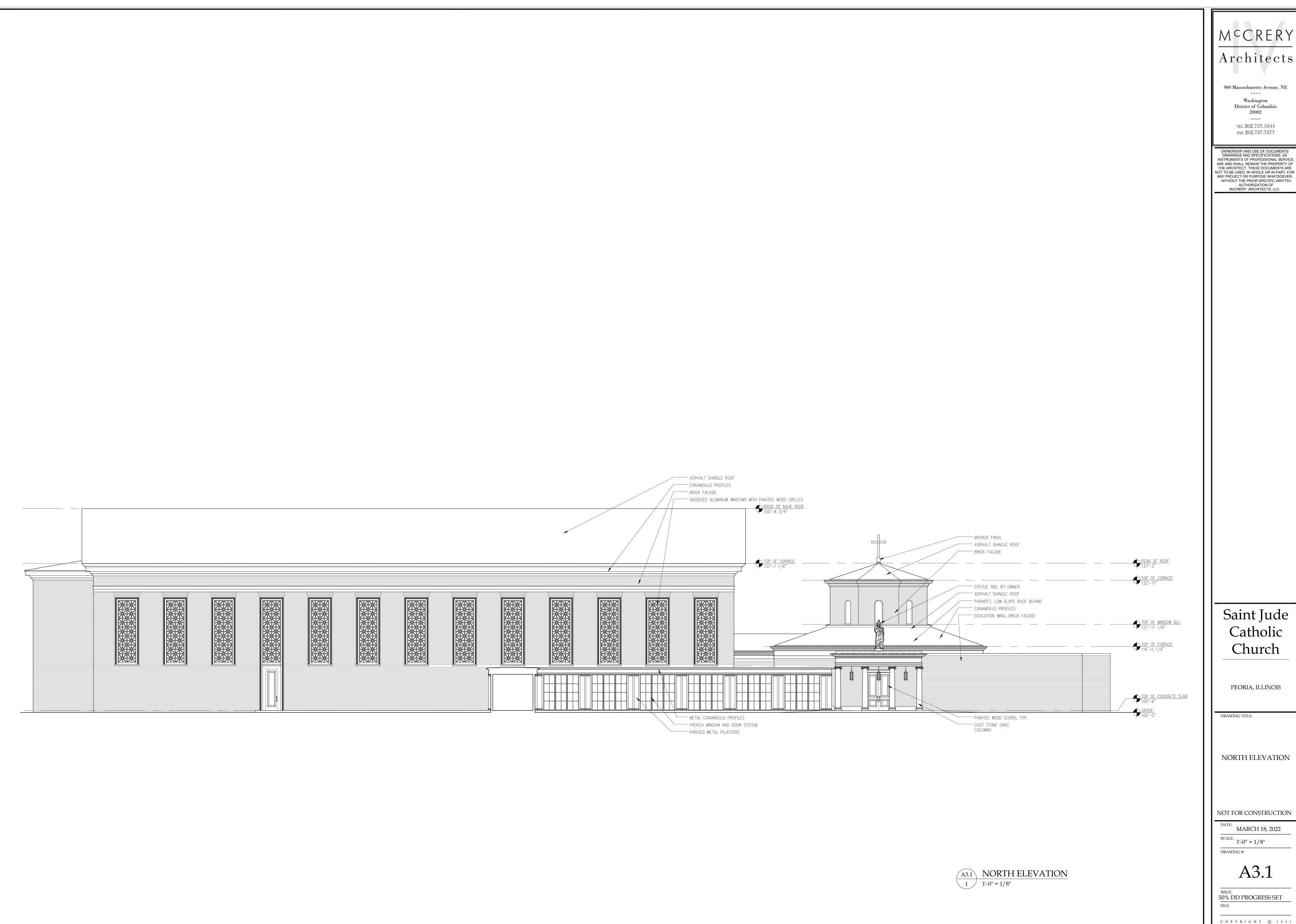
SOUTHWEST ADJACENT PROPERTY ACROSS WILHELM RD. IS

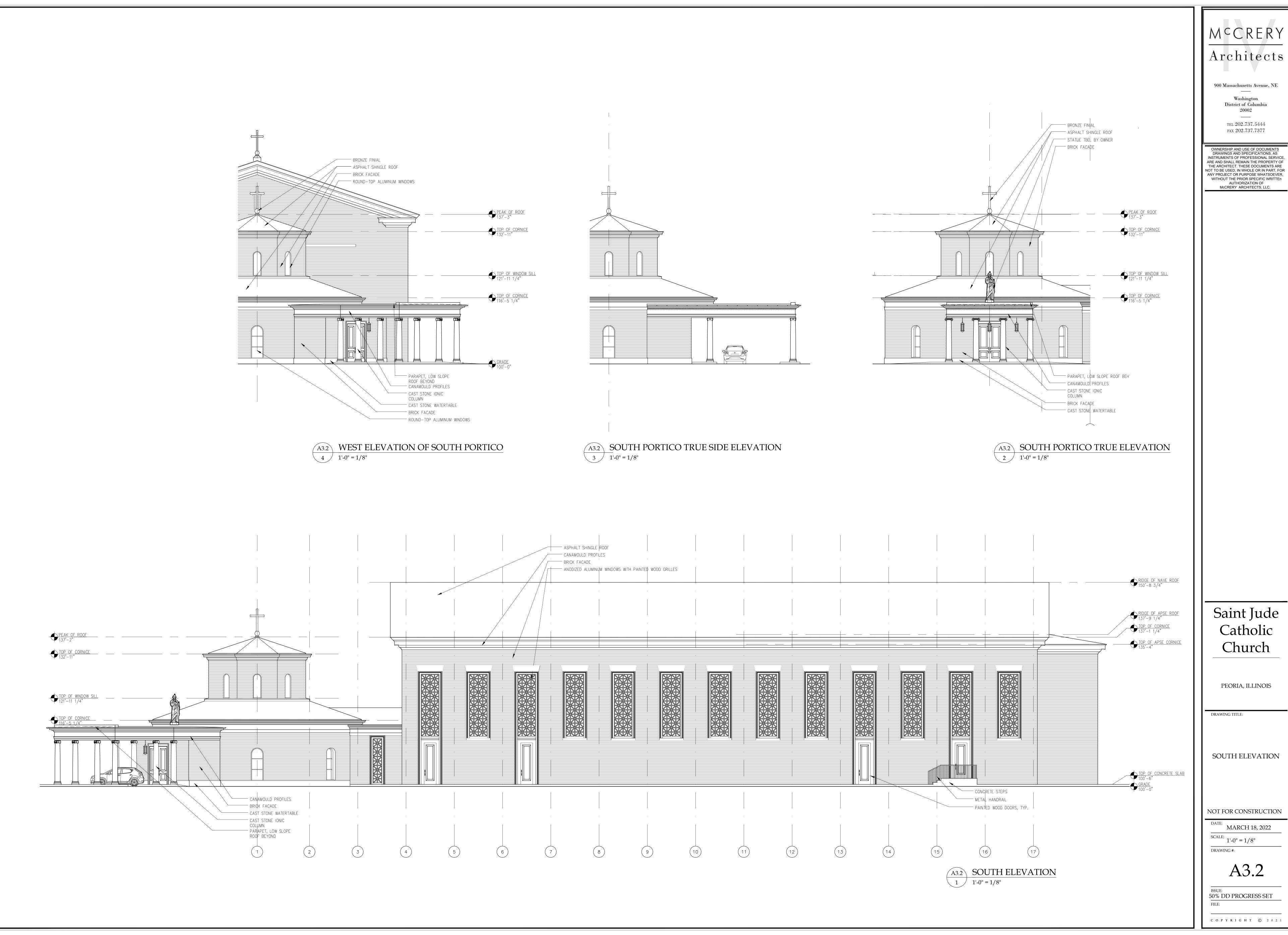
17.74 ACRES±

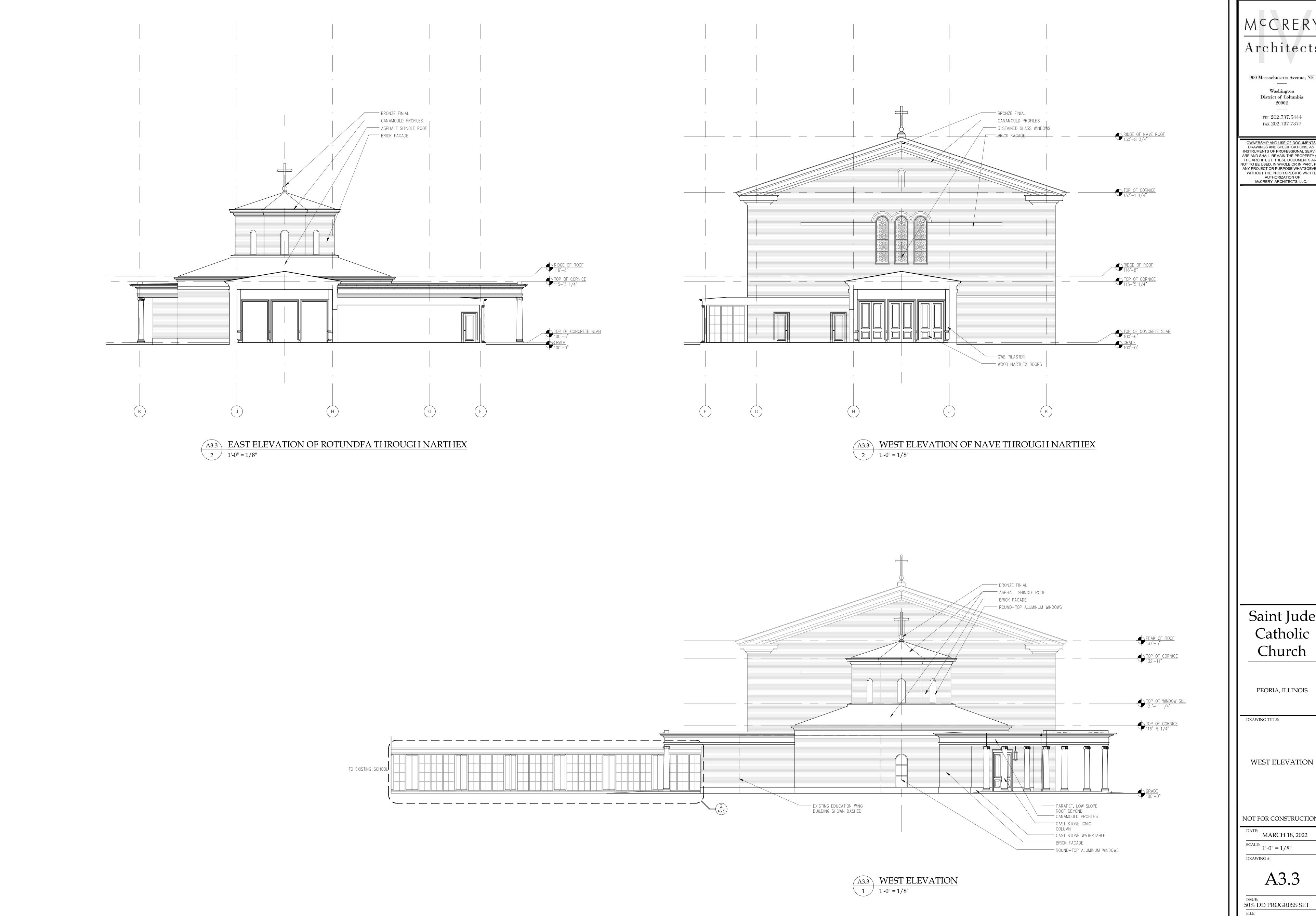
WITH SPECIAL USE

OVERALL EXISTING SITE EXHIBIT

PROJECT NO. 21-558 SHEET 1 OF 2 DRAWING NO.







Architects

900 Massachusetts Avenue, NE District of Columbia

TEL 202.737.5444FAX 202.737.7377

OWNERSHIP AND USE OF DOCUMENTS
DRAWINGS AND SPECIFICATIONS, AS
INSTRUMENTS OF PROFESSIONAL SERVICE, INSTRUMENTS OF PROFESSIONAL SERVICE,
ARE AND SHALL REMAIN THE PROPERTY OF
THE ARCHITECT. THESE DOCUMENTS ARE
NOT TO BE USED, IN WHOLE OR IN PART, FOR
ANY PROJECT OR PURPOSE WHATSOEVER,
WITHOUT THE PRIOR SPECIFIC WRITTEN
AUTHORIZATION OF
McCRERY ARCHITECTS, LLC.

Saint Jude Catholic Church

PEORIA, ILLINOIS


WEST ELEVATION

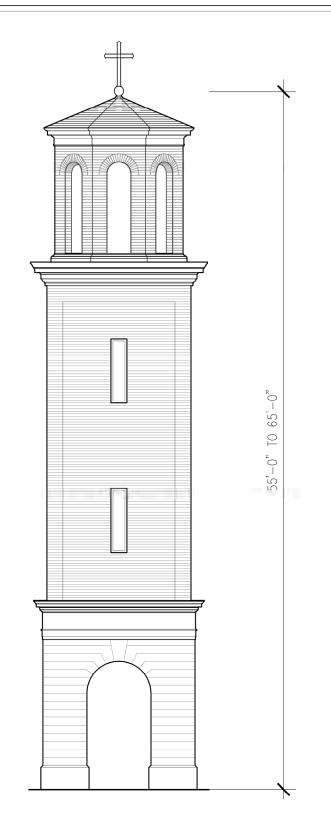
NOT FOR CONSTRUCTION

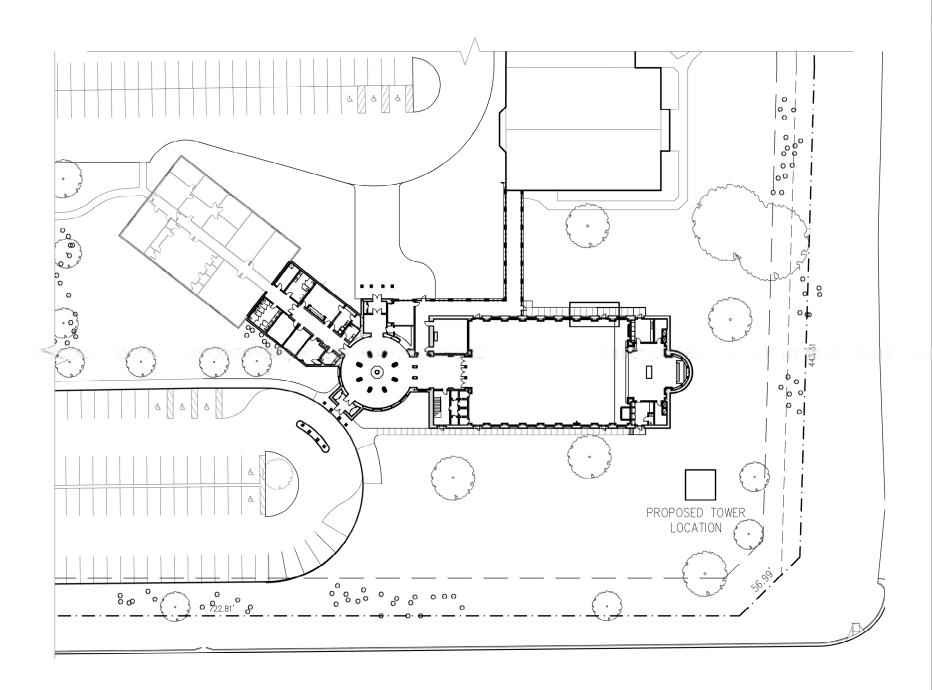
SCALE: 1'-0" = 1/8"

50% DD PROGRESS SET

C O P Y R I G H T © 2 0 2 1







MCCRERY | Architects

Washington, District of Columbia 20002 202 | 737 | 5444 www.mccreryarchitects.com

ST. JUDE ROMAN CATHOLIC CONGREGATION NEW CHURCH BUILDING

PEORIA, ILLINOIS

drawing name:

PROPOSED TOWER

1/8" = 1'-0" date issued: 1 FEBRUARY 2022

Map of Recommendations

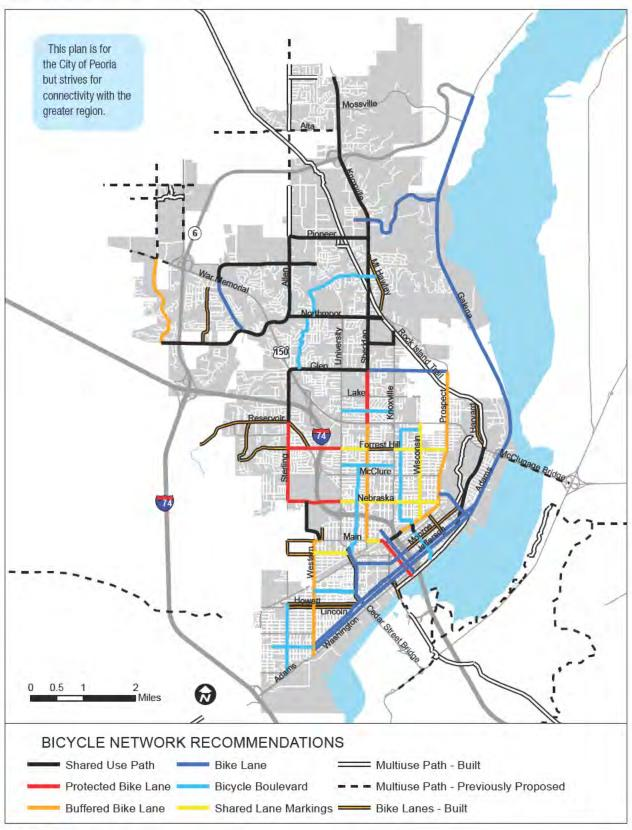


Figure 25.





