

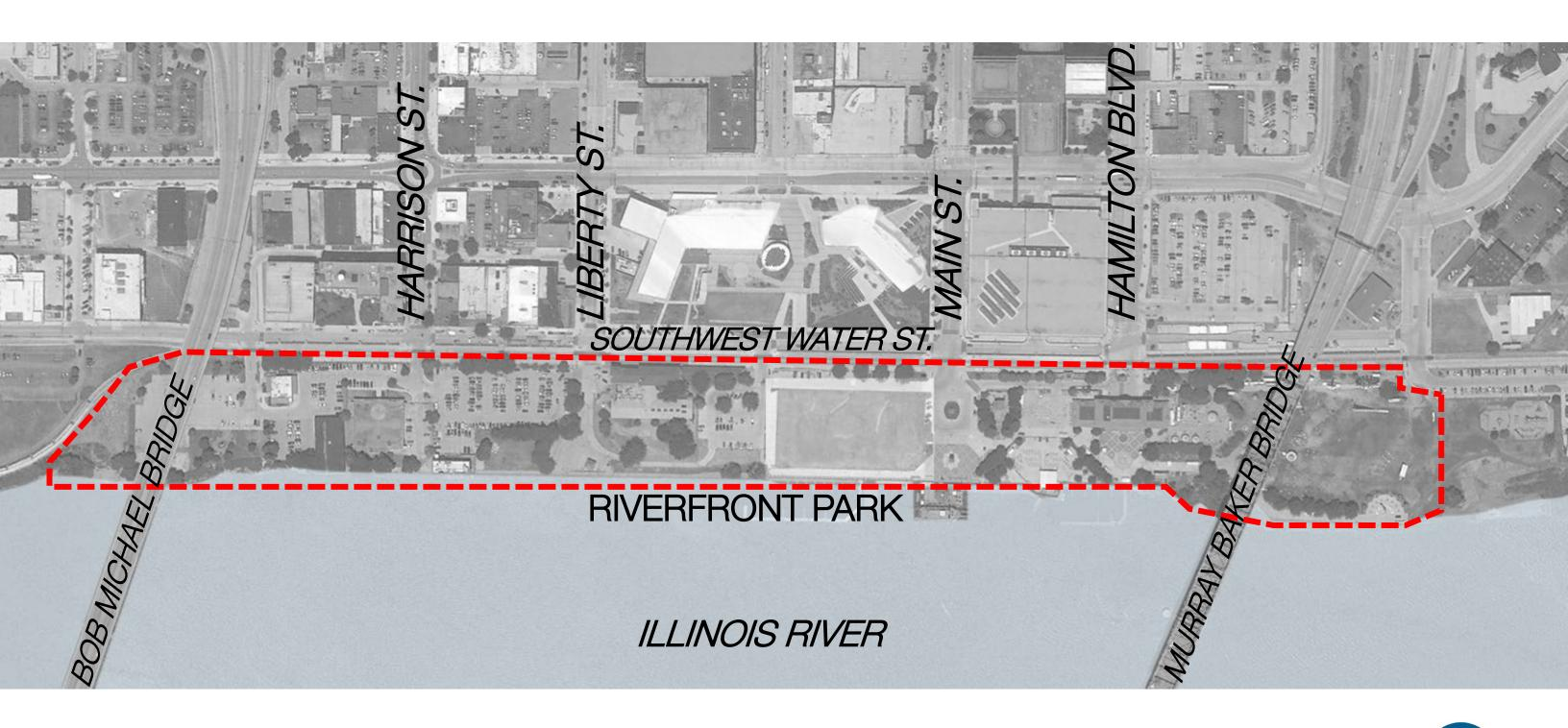
# PEORIA RIVERFRONT

JULY 25, 2023





#### PEORIA RIVERFRONT





#### PUBLIC ENGAGEMENT TIMELINE

# 2017

- May
   Riverfront
   Village
   Survey
- May
   Riverfront
   Village
   structure
   demolition

#### 2018

- May Public Meeting
- May CAG\*
   Meeting 1
- July CAG\* Meeting 2
- September CAG\*Meeting 3
- October Stakeholder Meeting
- November Stakeholder Meeting

#### 2019

- April Public Meeting Charette
- August CAG\* Meeting 4

#### 2020

February Meeting with City

#### 2021

- Fall Meeting with Riverfront Business and Farmer's Market
- December Meeting

2022

- January Meeting with City
- February
   Meeting
   with Elected
   Officials
- April Stakeholder Meeting
- May Stakeholder Meeting
- June Parking Review
- September Meeting with City

February
 Farmer's
 Market
 Parking


2023

- April Farmer's Market Layout
- June Banner/Pub lic Safety




#### RESILIENCY

#### **LAND**



- Land efficiency / preservation
- New land dedicated to open space
- Open space dedicated for pedestrians

#### **WATER**



- Stormwater management
- Water conservation
- Water quality
- Flood protection

#### **HABITAT**




- Habitat creation, preservation, & restoration
- Habitat quality
- Population & species richness

## MATERIALS & WASTE



- Reused & recycled materials
- Waste reduction / management

# CARBON, ENERGY, & AIR QUALITY



- Energy use / efficiency
- Air quality
- Temperature
   & urban heat
   island effect
- Carbon sequestrationn & avoidance

#### **SOCIAL**



- Recreational & social value
- Cultural preservation
- Health & well-being
- Safety / security
- Scenic quality & views
- Access & equality

#### **ECONOMIC**



- Operations & maintenance plan
- Job creation
- Visitor spending
- Increased downtown tax revenue
- Economic development potential

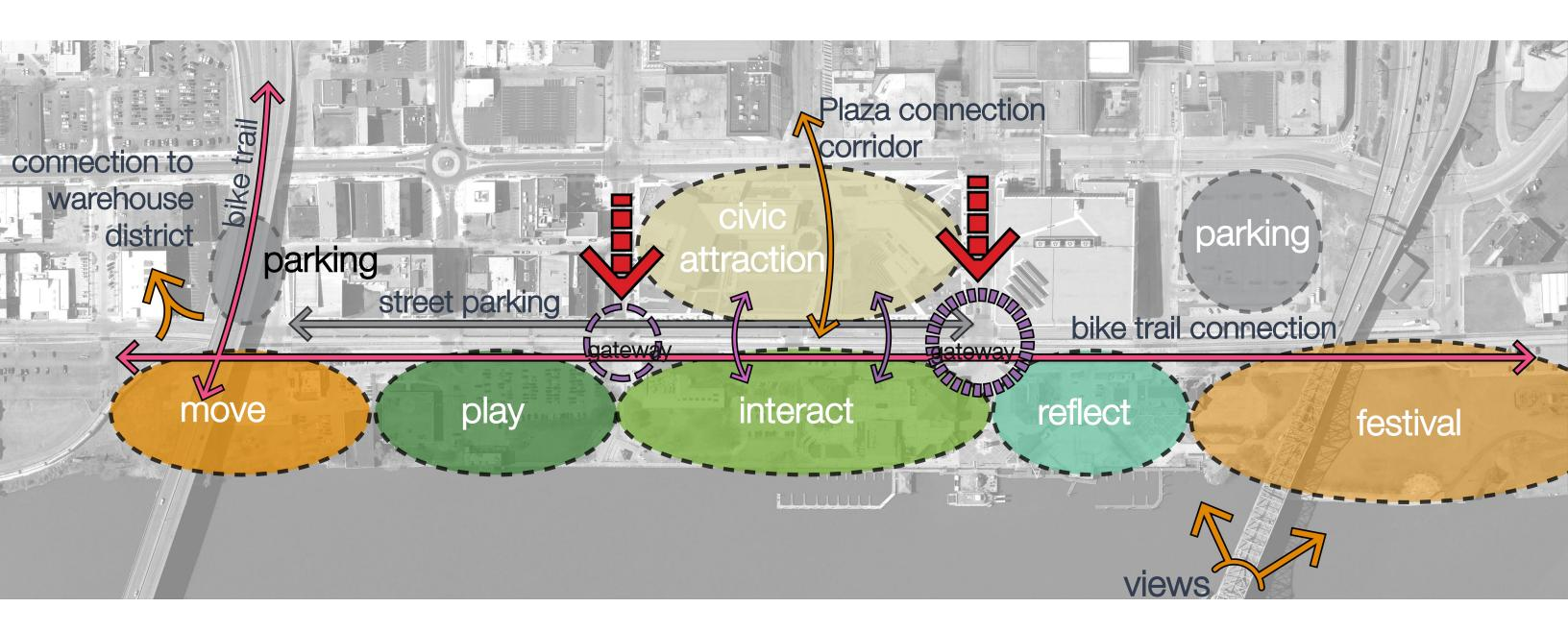




#### RIVERFRONT VILLAGE STRUCTURE

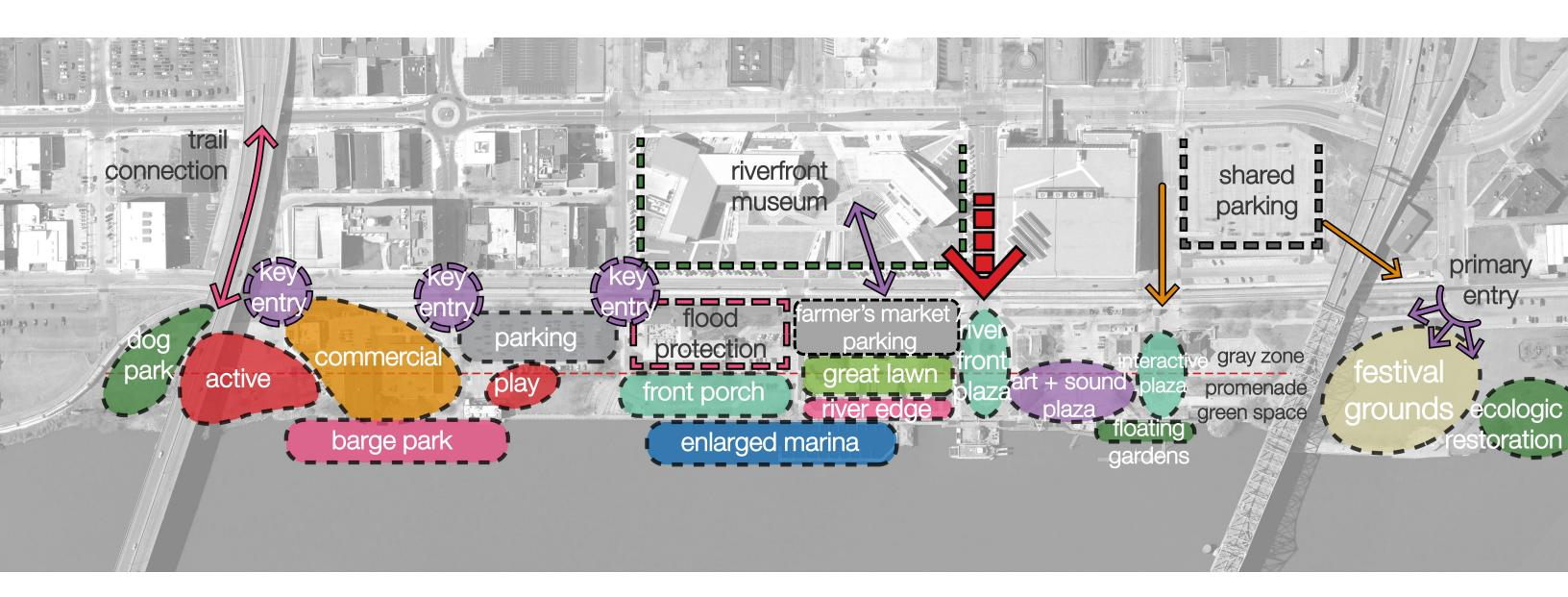


#### PEORIA RIVERFRONT PROGRAM





#### PEORIA RIVERFRONT PROGRAM



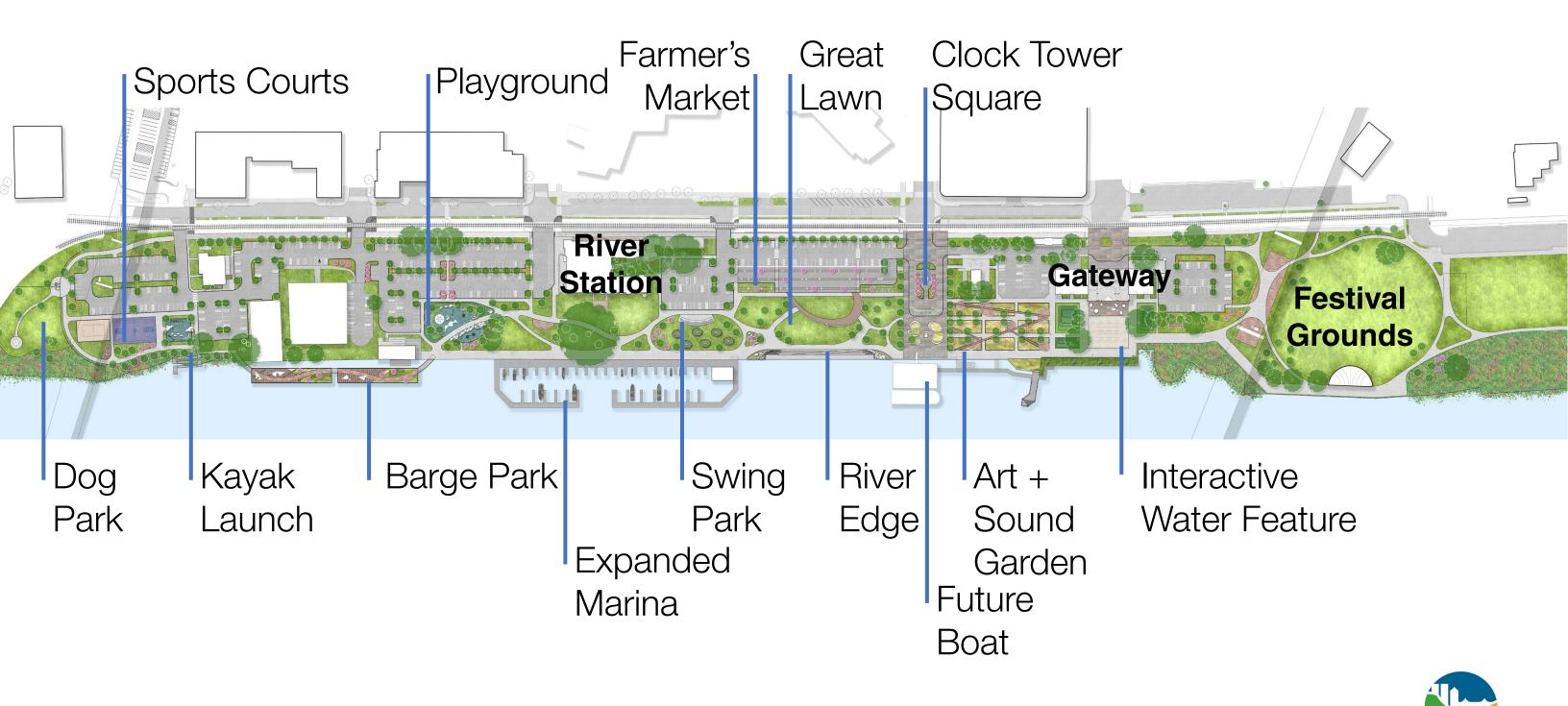


### PEORIA'S NEW RIVERFRONT PARK






#### PEORIA'S NEW RIVERFRONT PARK

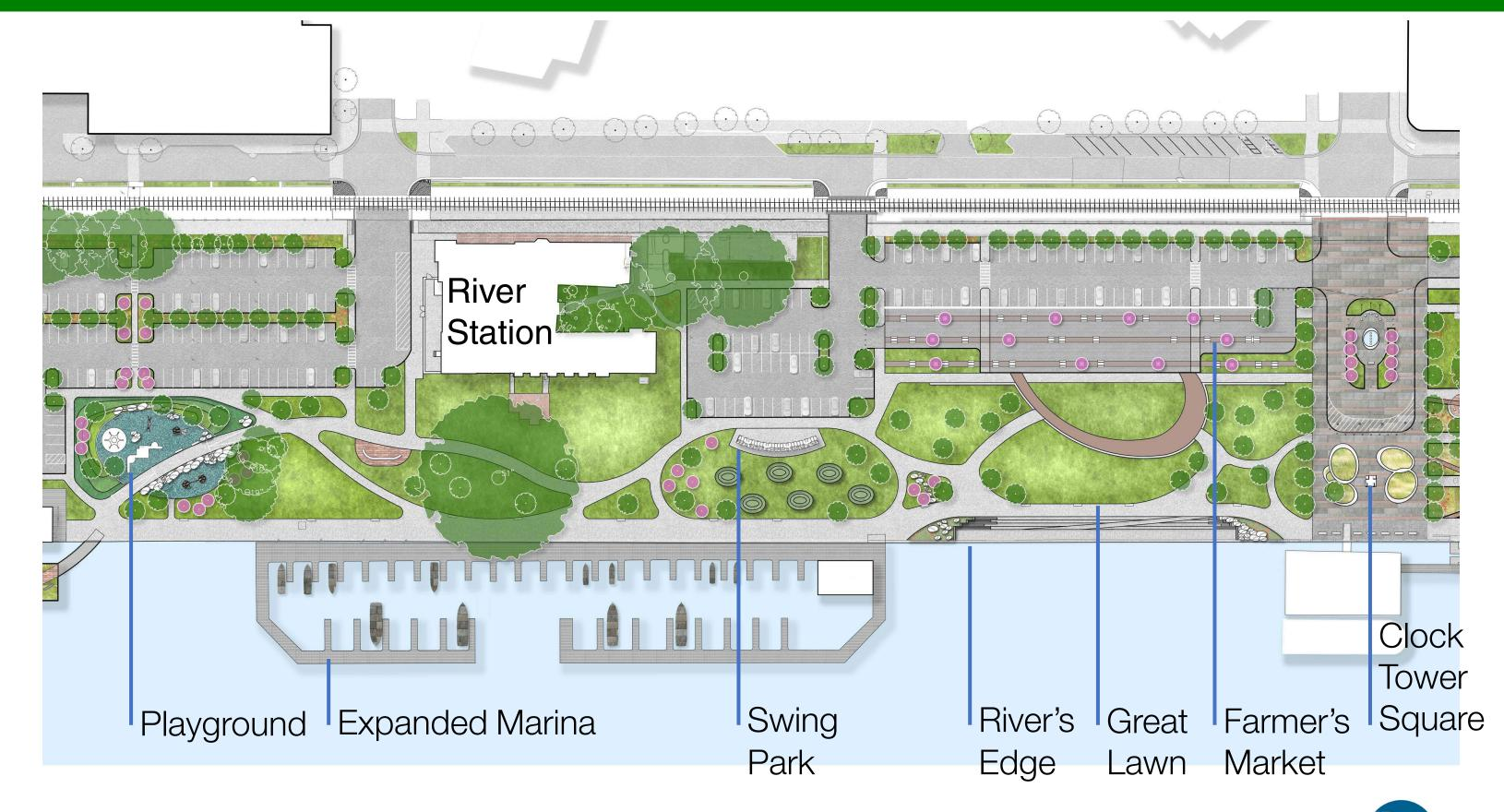


## BIRD'S EYE VIEW OF PEORIA RIVERFRONT PARK





#### 'INTERACT + PLAY' ENLARGEMENT VIEW





## GREAT LAWN & RIVER'S EDGE BIRD'S EYE VIEW





#### RIVER'S EDGE VIEW





#### FLEXIBLE RIVER PLAZA VIEW





#### RIVER PLAZA WITH FARMERS MARKET VIEW

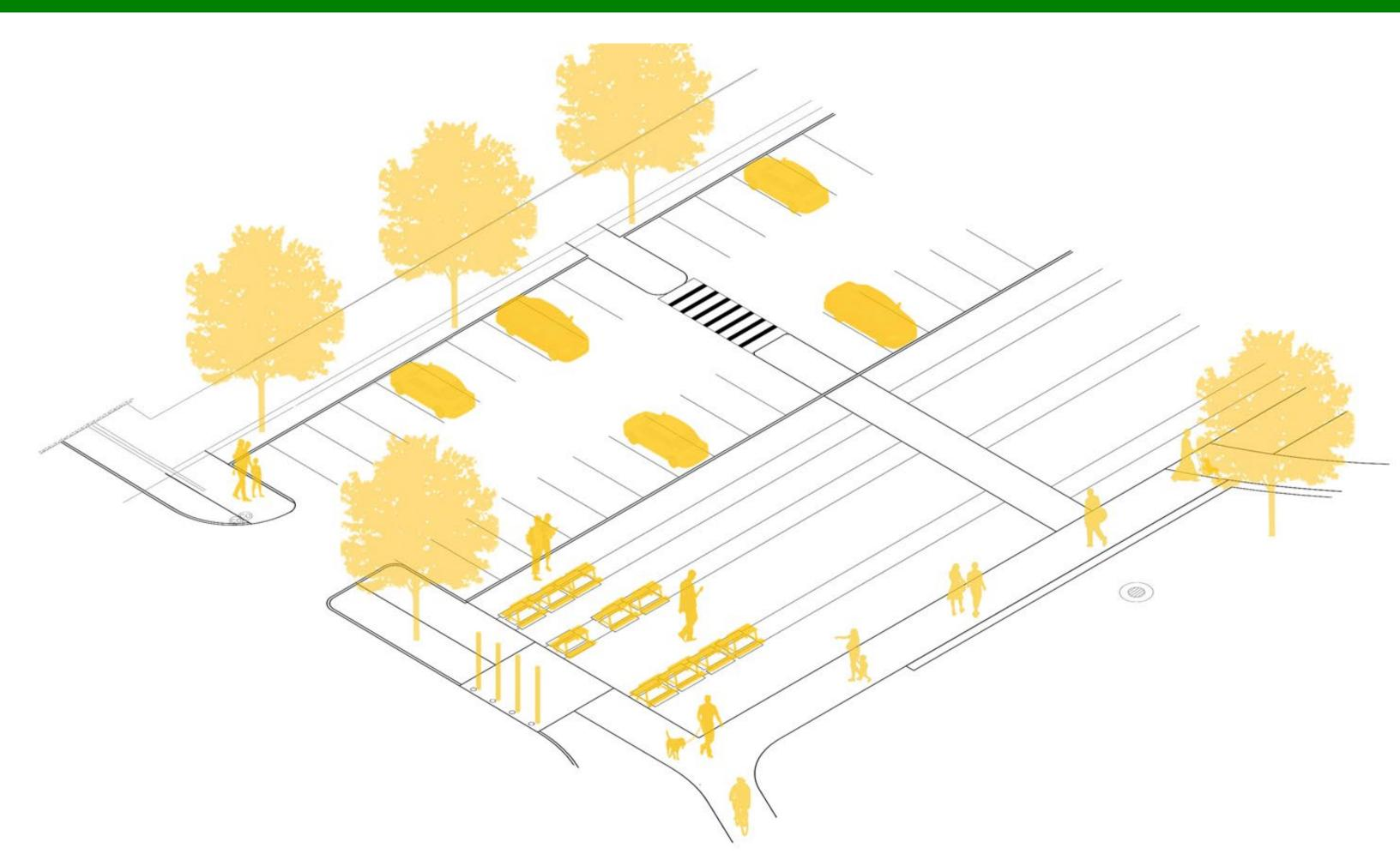




## FLEXIBLE RIVER PLAZA TABLES OUT



### FLEXIBLE RIVER PLAZA TABLES IN



## SWING SEATING AT GREAT LAWN VIEW





#### CLOCK TOWER PLAZA VIEW



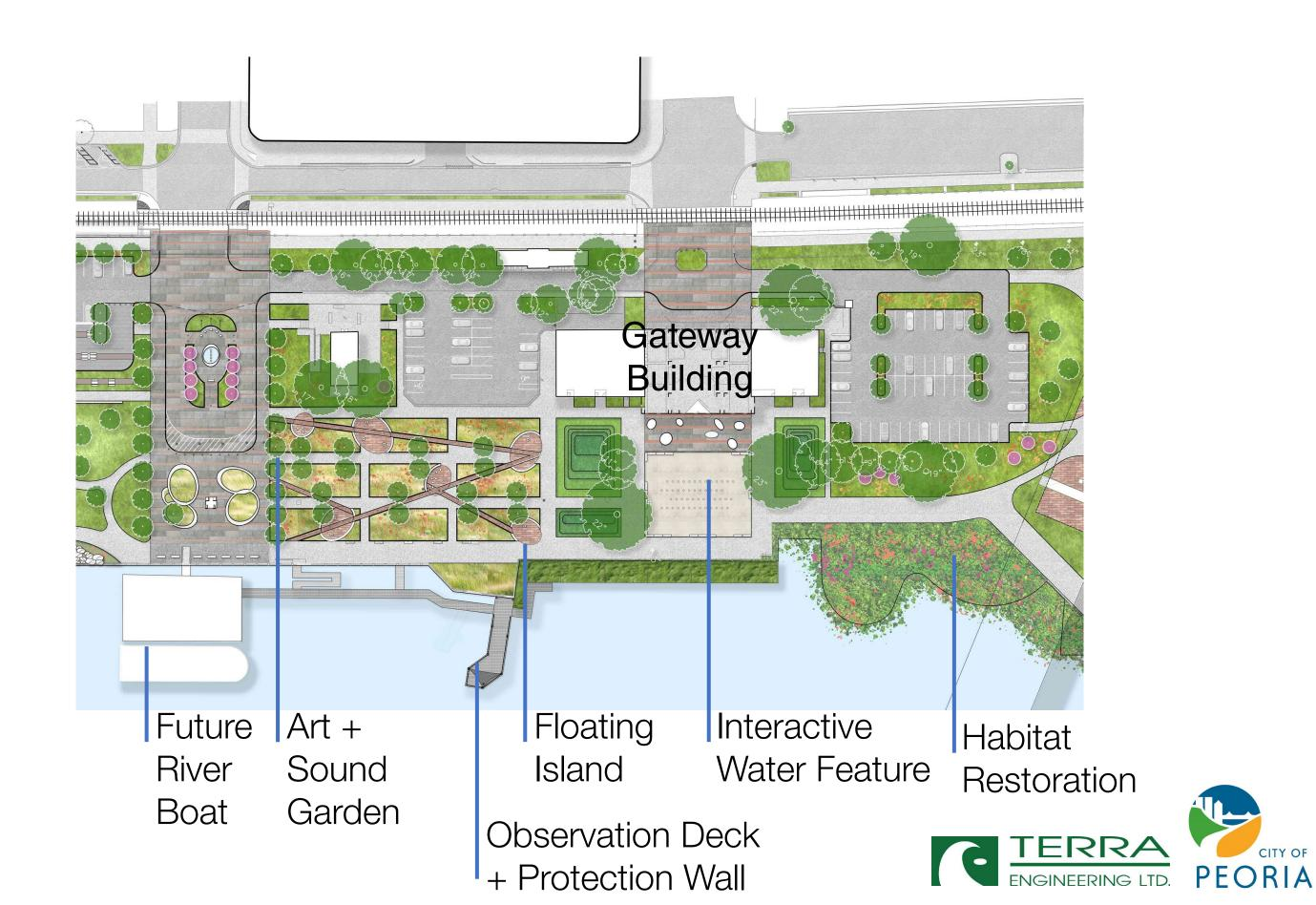


## CLOCK TOWER PLAZA VIEW





#### 'REFLECT' ENLARGEMENT PLAN



#### ART + SOUND GARDEN VIEW





## INTERACTIVE FOUNTAIN VIEW





#### 'FESTIVAL' ENLARGEMENT PLAN



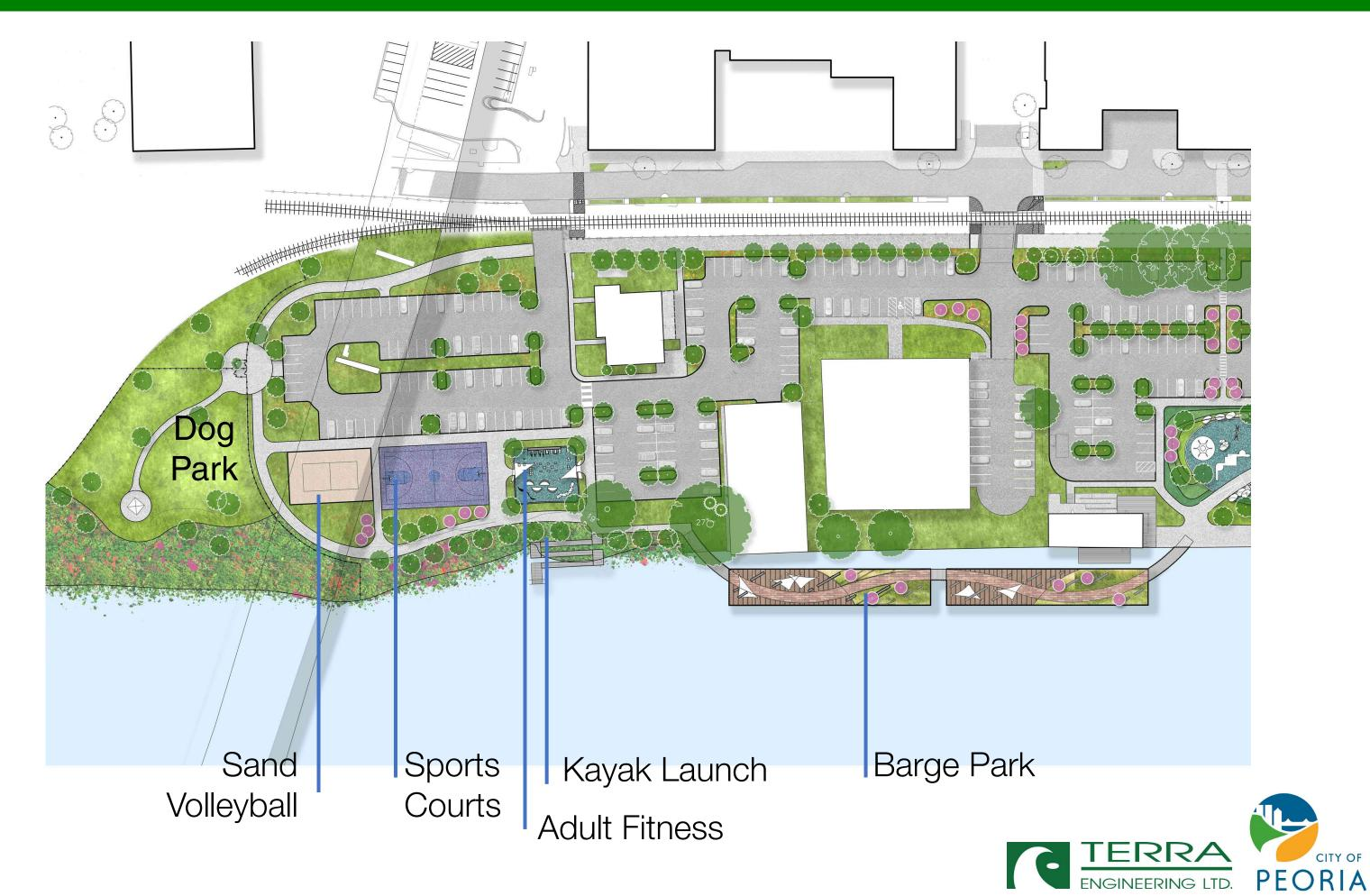


#### BAND SHELL VIEW






#### 'MOVE' ENLARGEMENT PLAN



#### PLAYGROUND VIEW





#### BARGE PARK VIEW



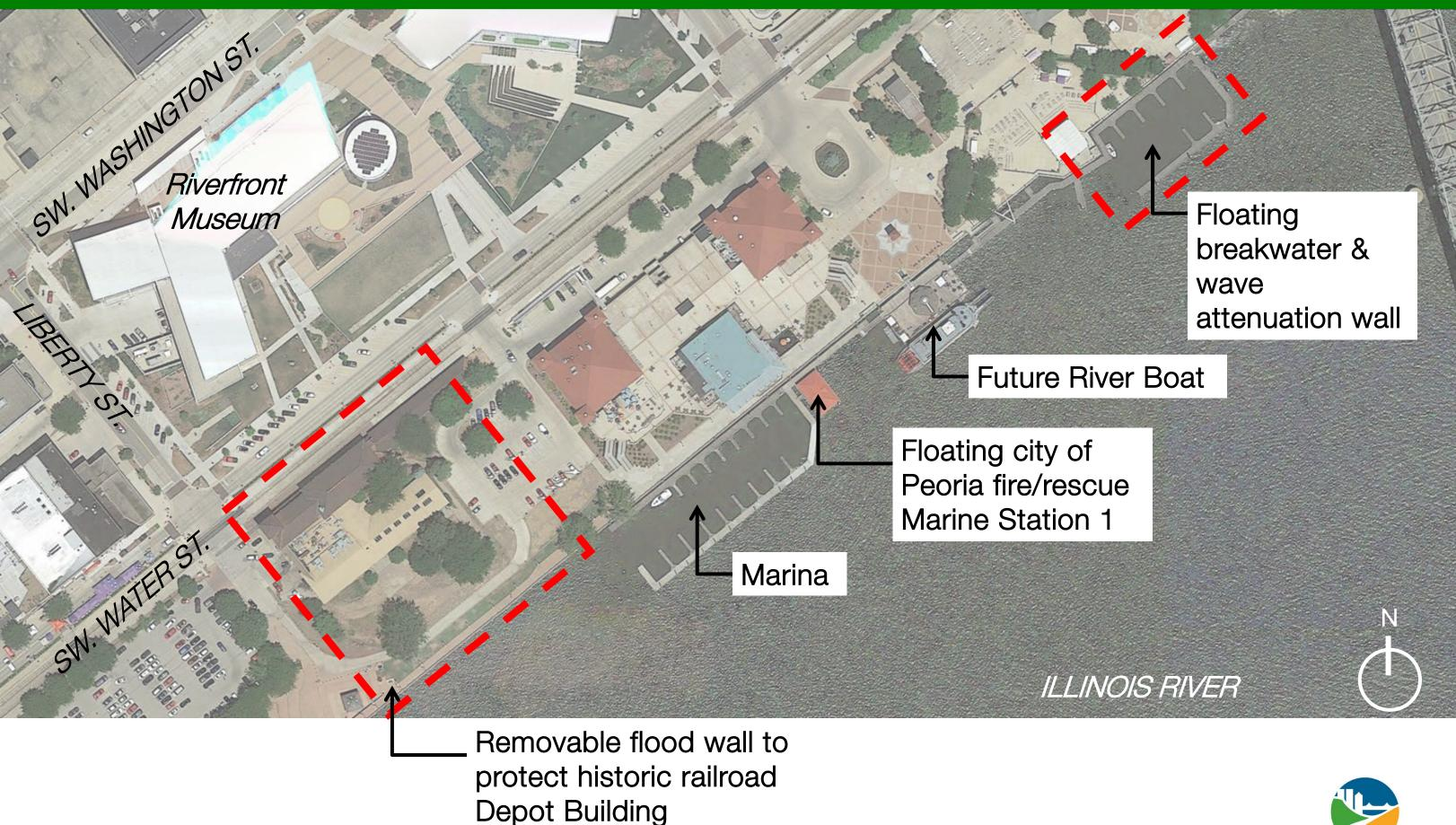


#### ADULT OUTDOOR FITNESS STATION



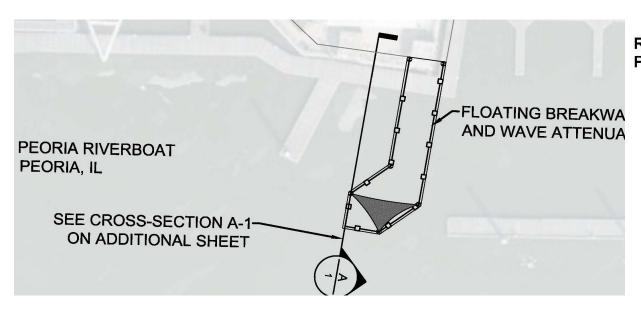


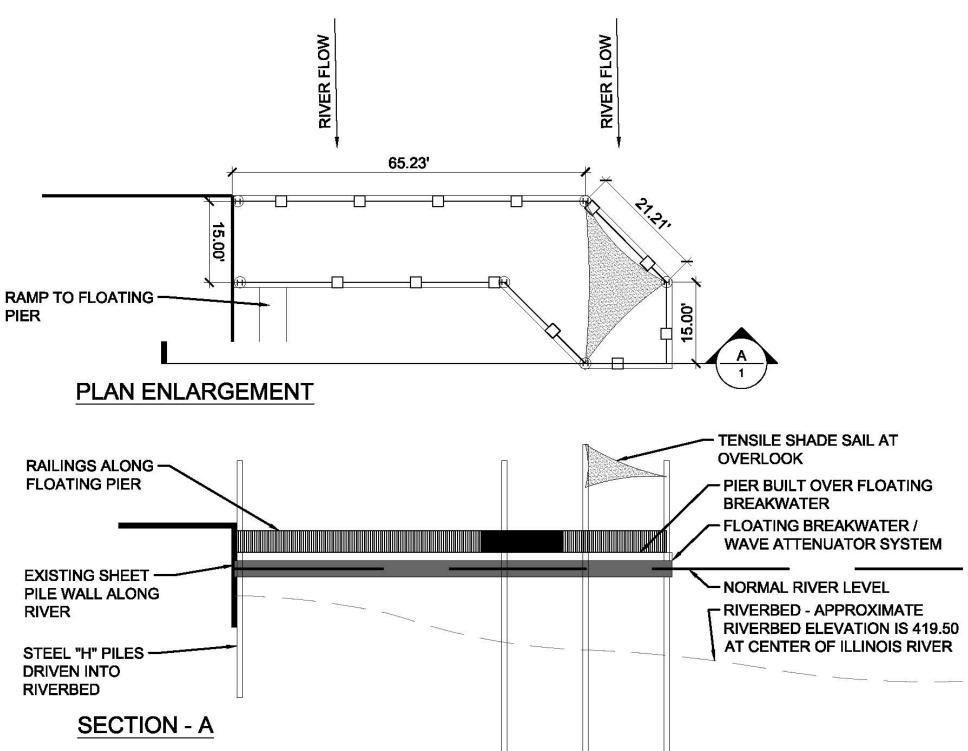
#### FLOOD WALL PROTECTION






#### FLOOD WALL PROTECTION







## FLOOD WALL PROTECTION

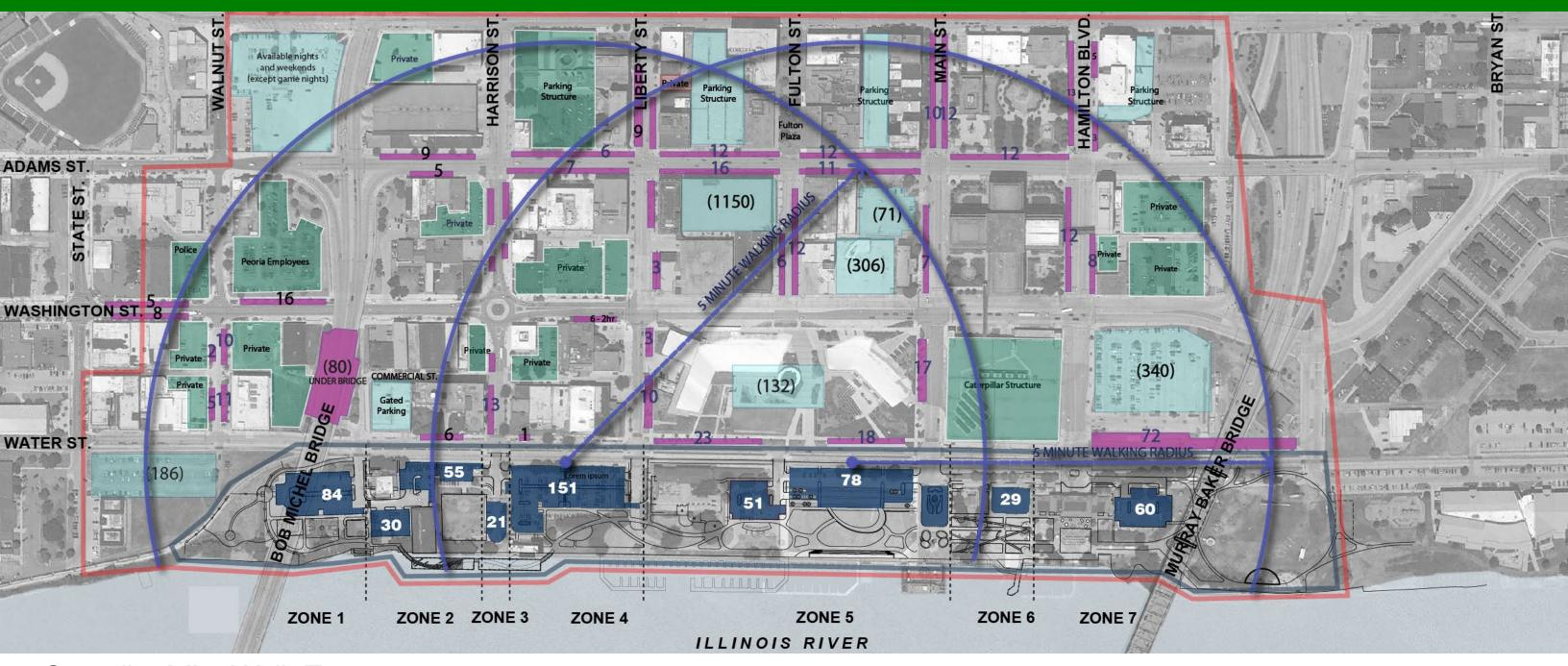








#### EXISTING PARKING INVENTORY



Overall 5 Min. Walk Zone

Parking Type Qty.

Public Street Parking 525

Flexible Parking Structure 2,185

Riverfront Parking 567

Total ±3,277

Public Street Parking

Flexible Parking Structure

Private Parking

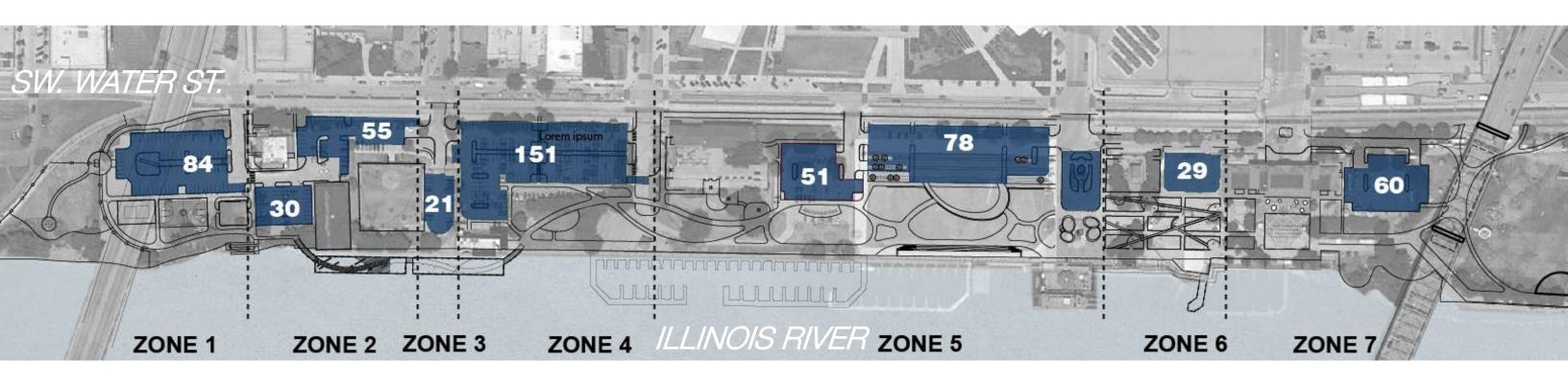
Riverfront Parking

— Project Limits

— Study Area



#### PARKING STUDY – RIVERFRONT PARKING

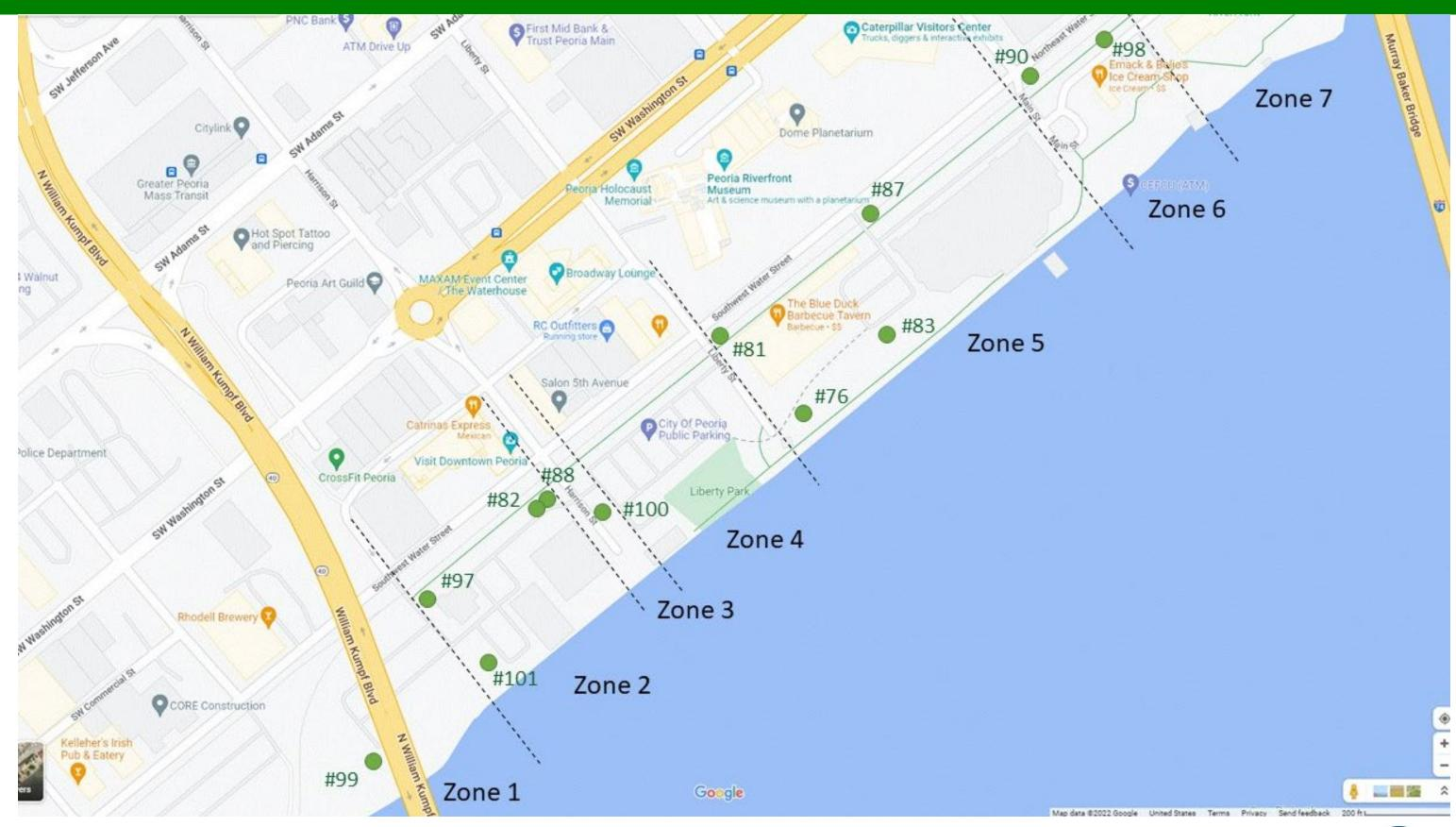


#### Riverfront Parking Count

Parking Zone	<b>Existing</b>	<b>Proposed</b>	Net Change
Zone 1	103	84	-19
Zone 2	89	85	-4
Zone 3	21	21	0
Zone 4	171	151	-20
Zone 5**	136	129	-7
Zone 6	29	29	0
Zone 7*	0	60	60
Total	549	559	10



#### PARKING STUDY MAY 2022



Camera locations for riverfront market



#### SAFETY AND SECURITY

"

According to a systematic review of research on the relationship between violent crime and urban green space, the presence of parks and other green space reduces urban crime. Potential causes include the role of green spaces in social interaction and recreation, their ability to affect community perception, their role in biophilic stress reduction and climate modulation, and their ability to indicate community ownership.

-International Journal of Environmental Research and Public Health Studies support green parks to reduce crime

Improved lighting

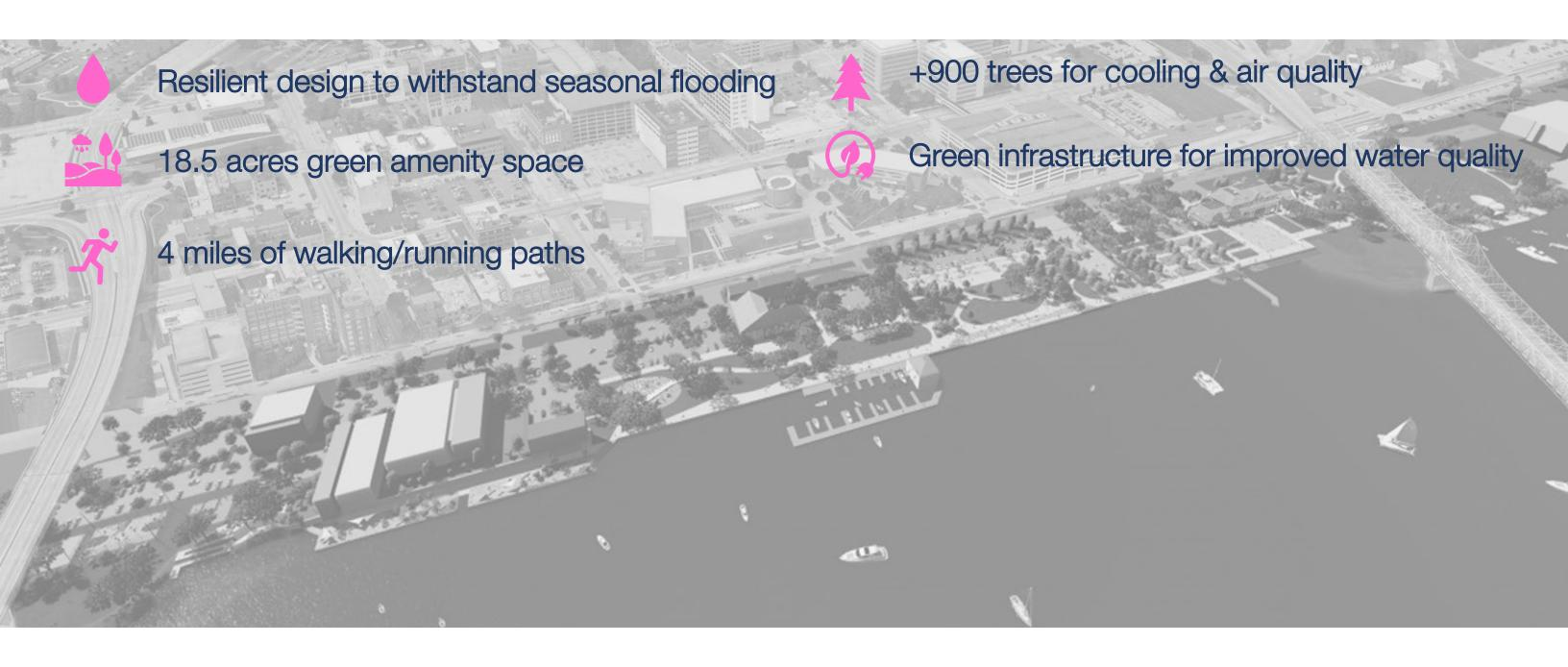
Security cameras

Contact with nature reduces precursors to crime like stress and aggression, making people feel happier and less inclined to engage in criminal acts.

-Can Parks Help Fight Crime? NC State University



#### BIRD'S EYE VIEW OF PEORIA RIVERFRONT PARK







## PEORIA RIVERFRONT

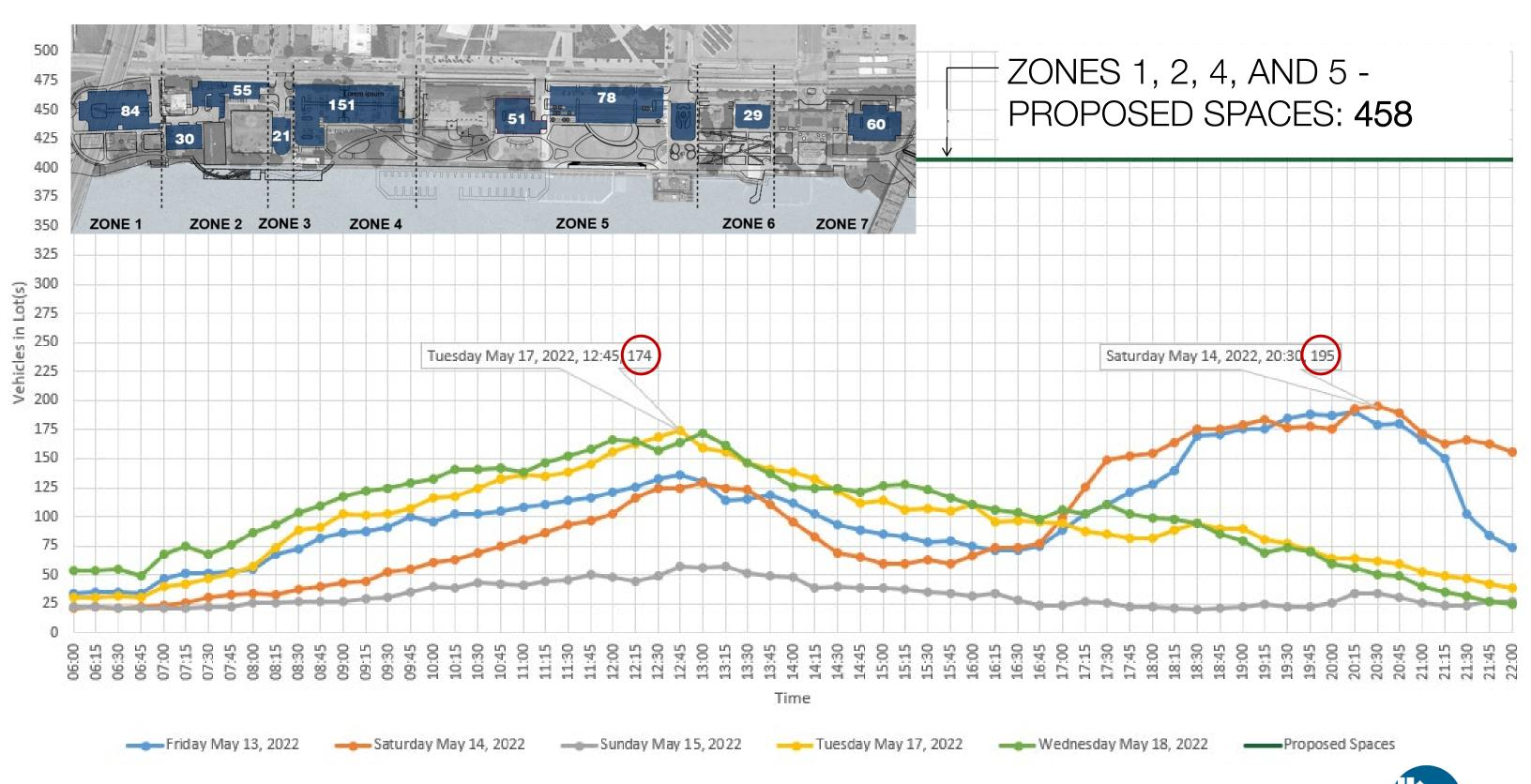
COMMENTS & QUESTIONS?





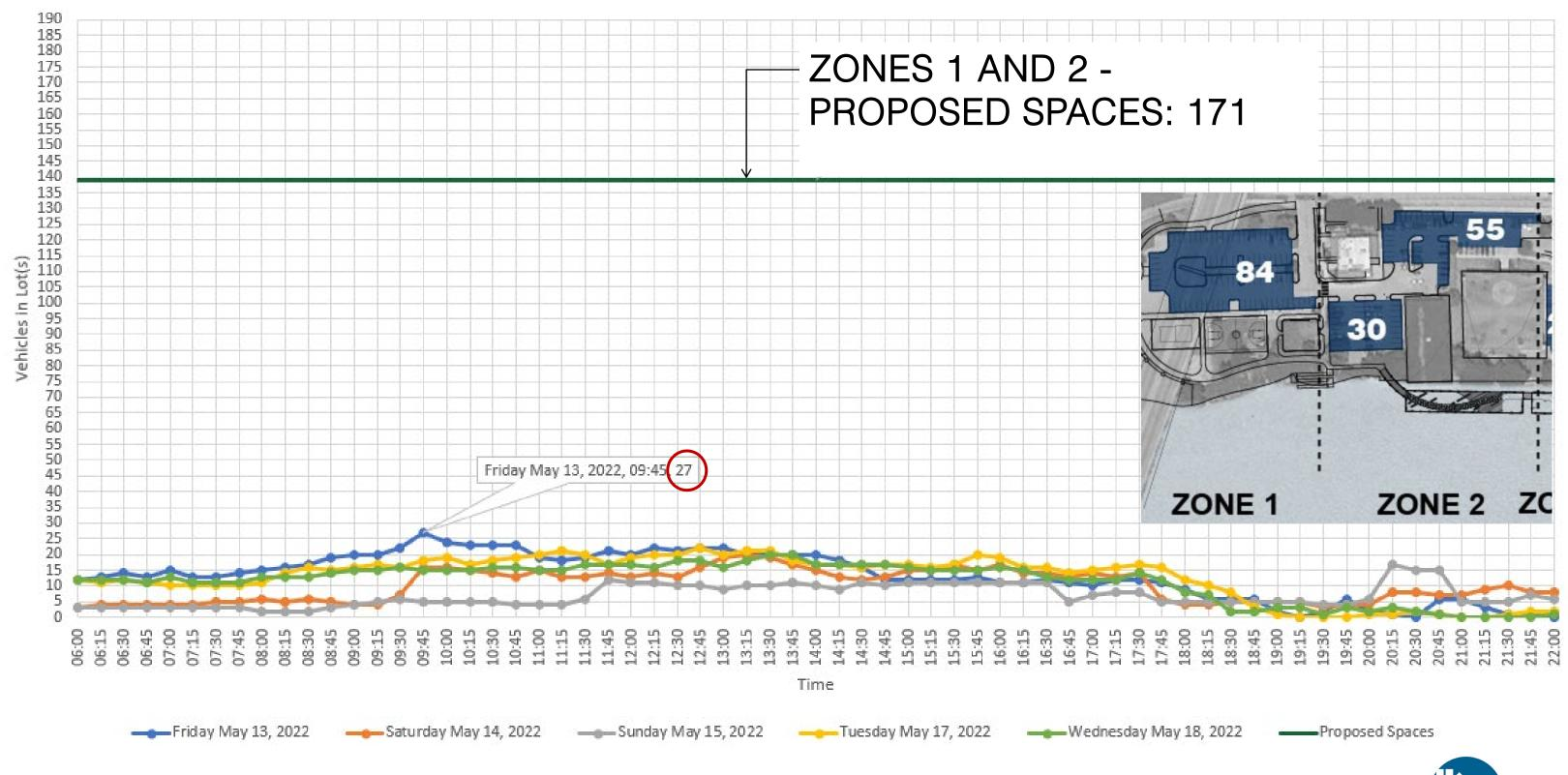
#### PARKING | TOTAL ZONES 1, 2, 4, AND 5\*

\*Lot 3 (20 spaces) was excluded due to gated/employee lot



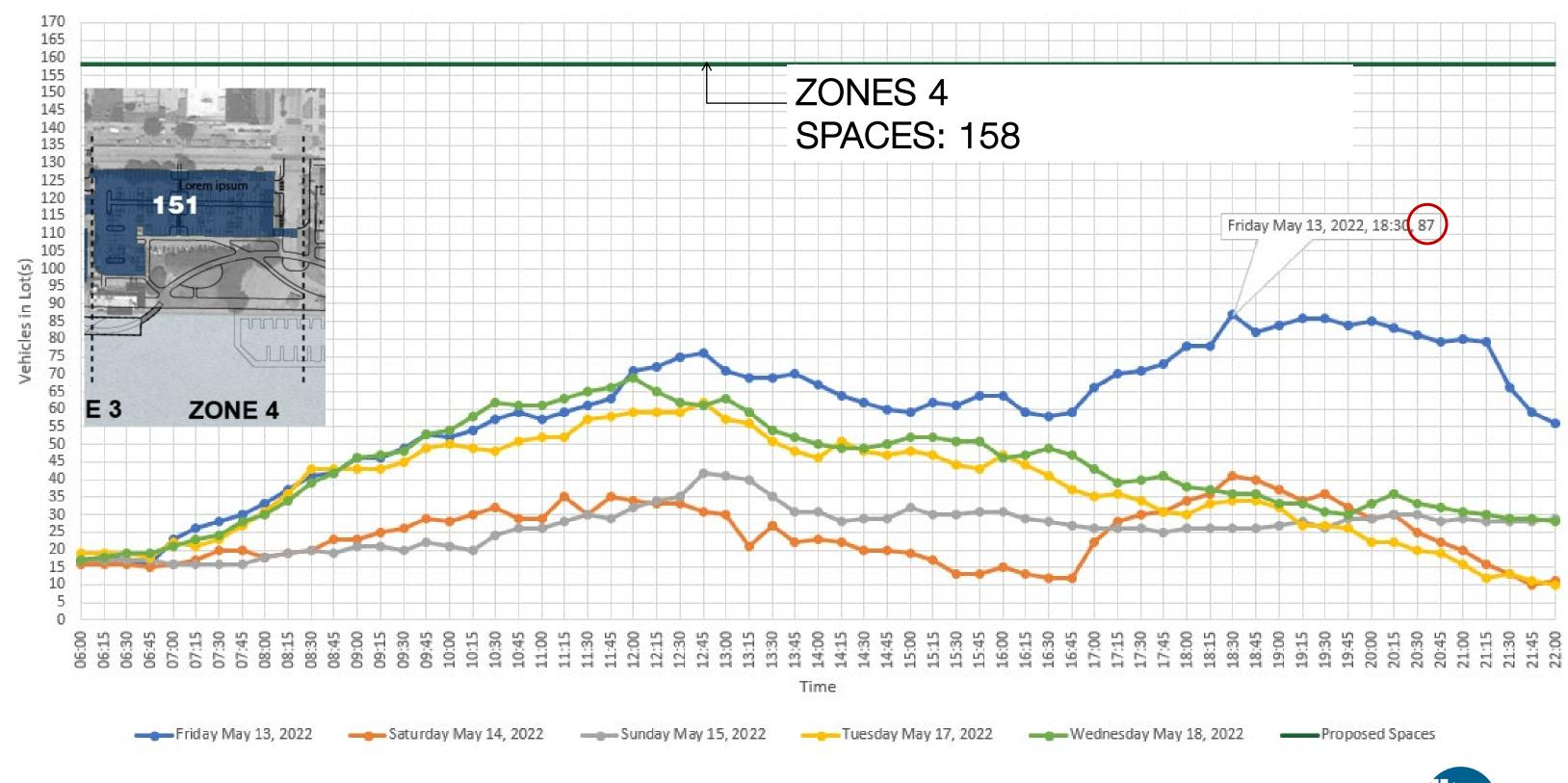


#### PARKING | ZONE 1 AND 2





#### PARKING | ZONE 4





#### PARKING | ZONE 5

