

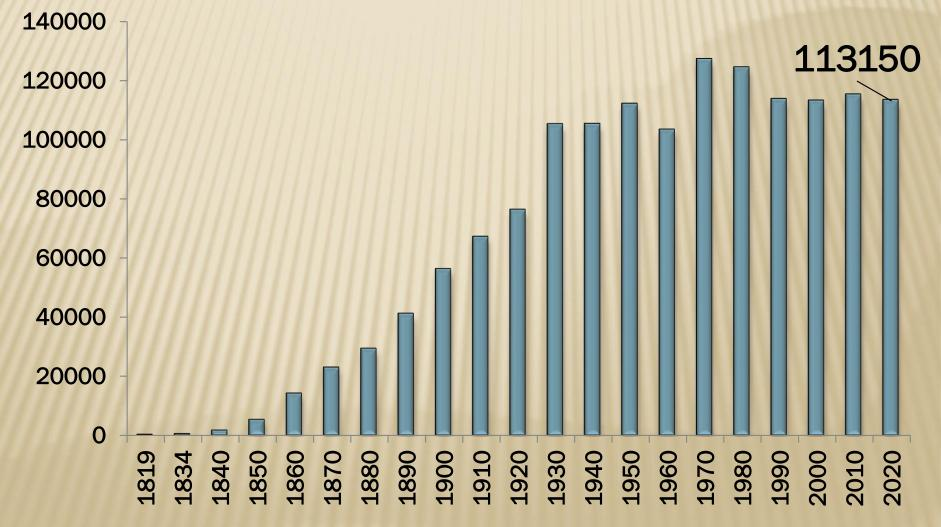
#### **CENSUS 2020 – INITIAL DATA RELEASE**

#### **CENSUS PREPARATION**

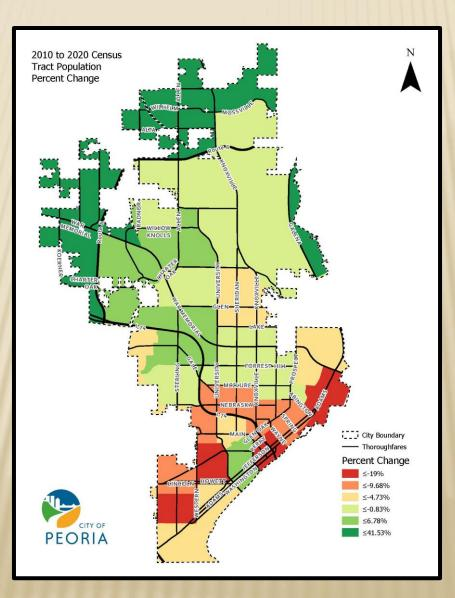
- **×** Boundary & Annexation Survey (BAS)
- x Local Update of Census Addresses (LUCA)
- **×** Complete Count Committee
  - + Chaired by Councilman Ruckriegel
- **×** Self-Response Cumulative Rate
  - + 68.3% self-response rate in Peoria vs 67% nationally
- Self-Response Internet Rate
  - + 55% self-response rate in Peoria vs 53.5% nationally

#### **HISTORIC POPULATION CHANGE**

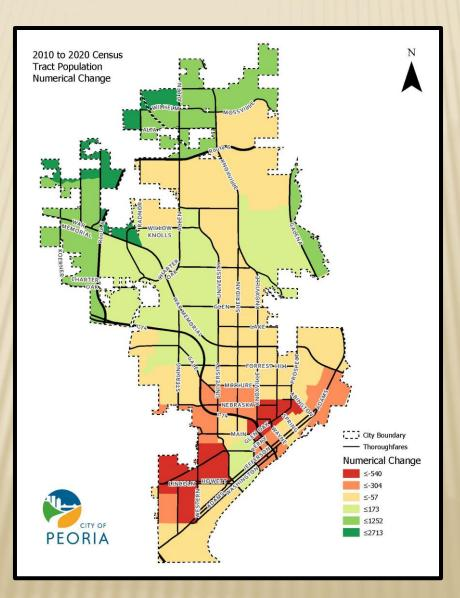
#### **Total City Population**



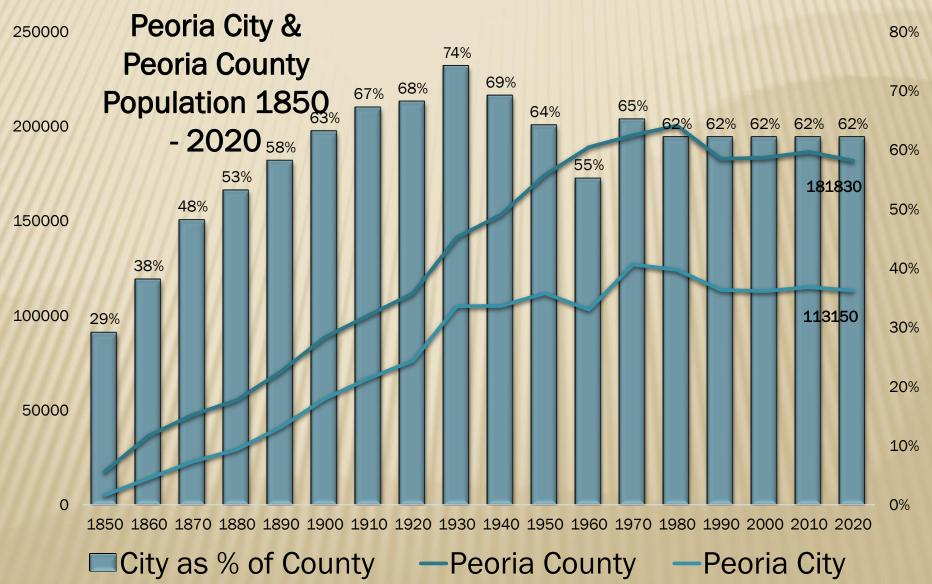
#### **POPULATION PERCENT CHANGE 2010 - 2020**



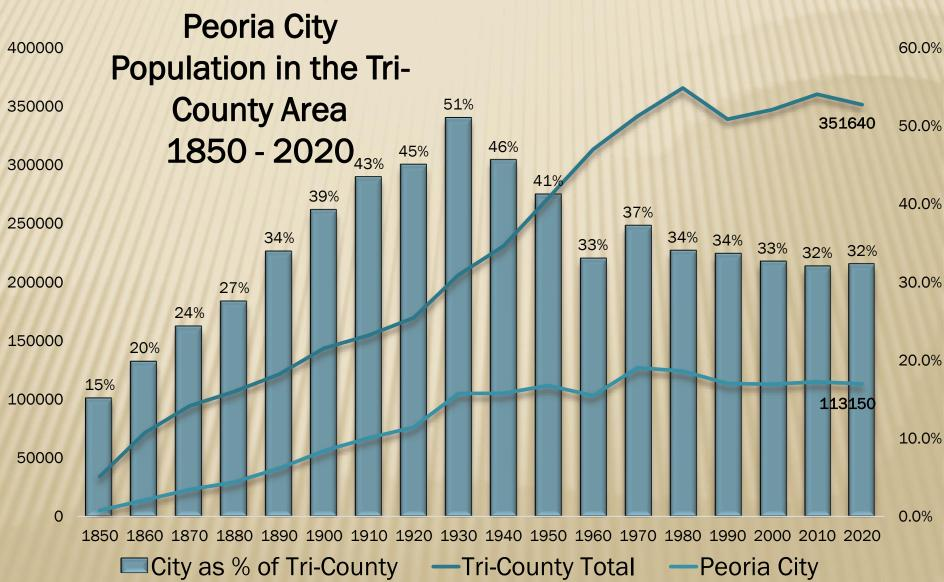
#### **POPULATION NUMERIC CHANGE 2010 - 2020**



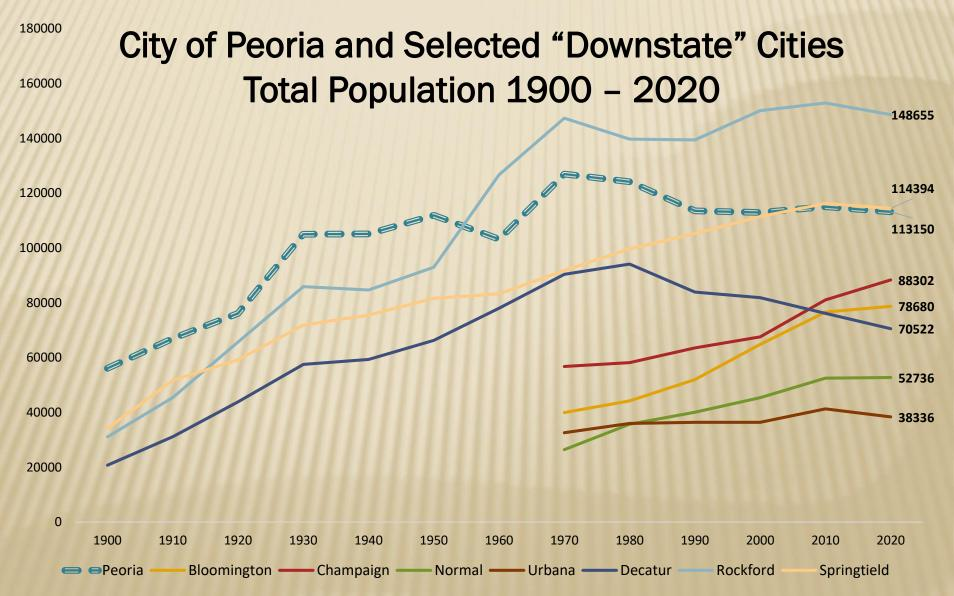
## **CITY OF PEORIA AND PEORIA COUNTY**



### **PEORIA IN THE TRI-COUNTY AREA**



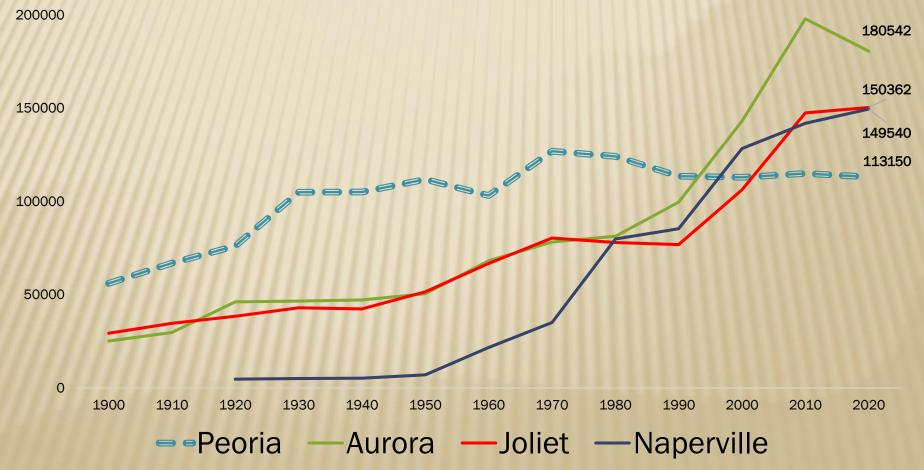
## **DOWNSTATE CITIES**



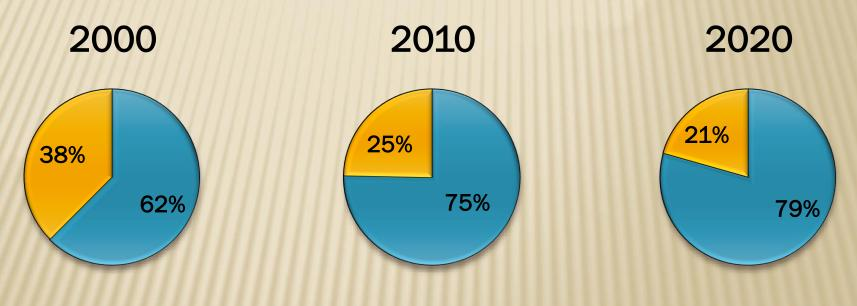
### **COLLAR COUNTY CITIES**

250000

#### City of Peoria and Selected "Collar County" Cities Total Population 1900 – 2020

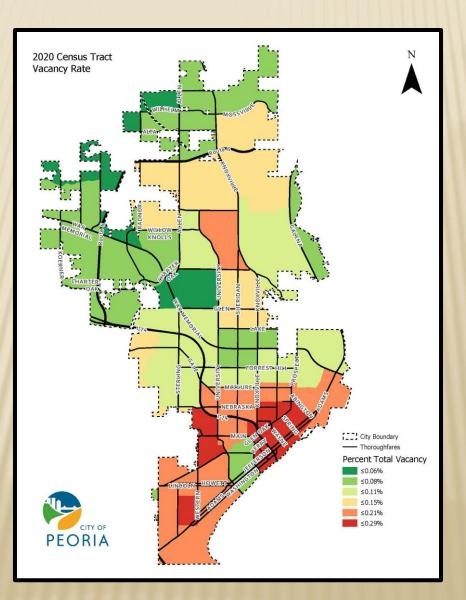


#### **SCHOOL DISTRICT 323 POPULATION**

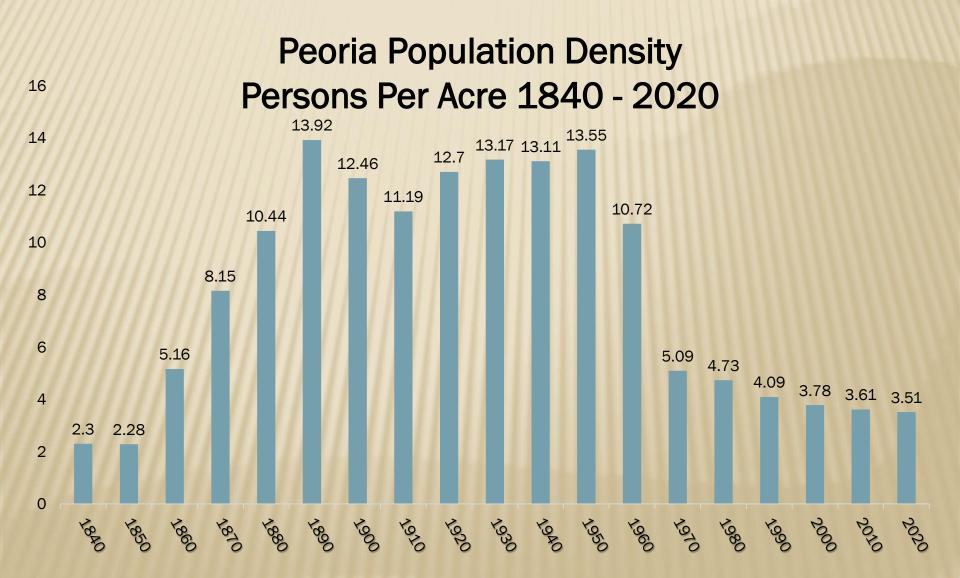


In Peoria Outside Peoria

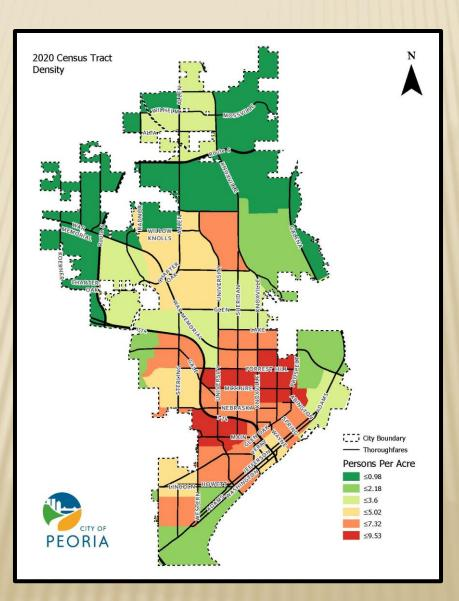
#### **HOUSING VACANCY 2020**



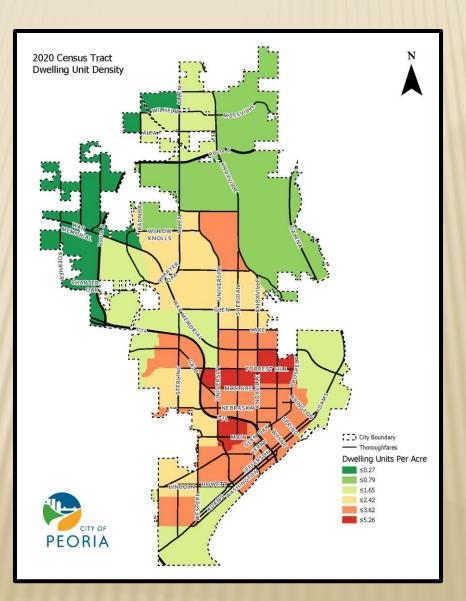
#### **HISTORIC POPULATION DENSITY**



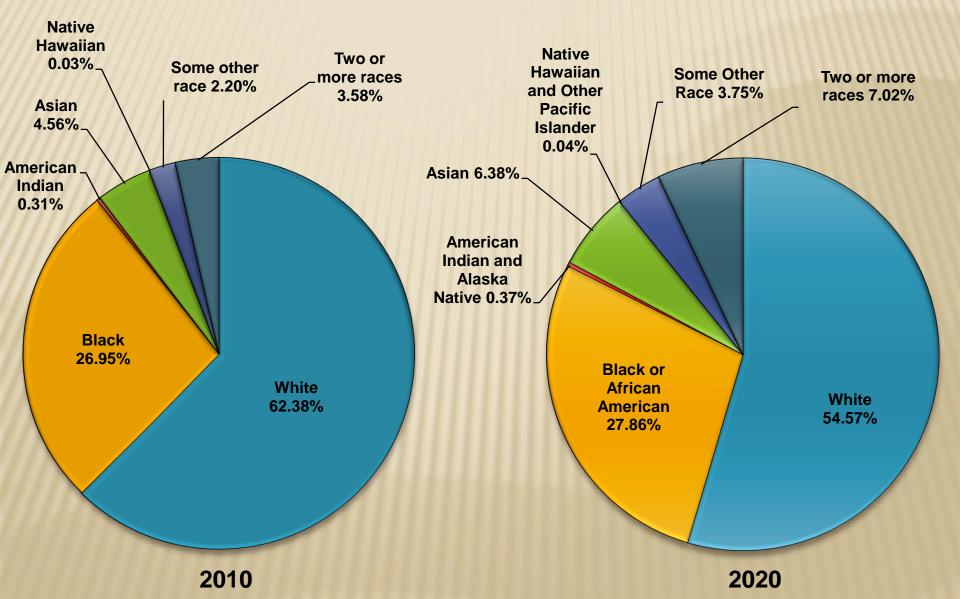
#### **POPULATION DENSITY 2020**



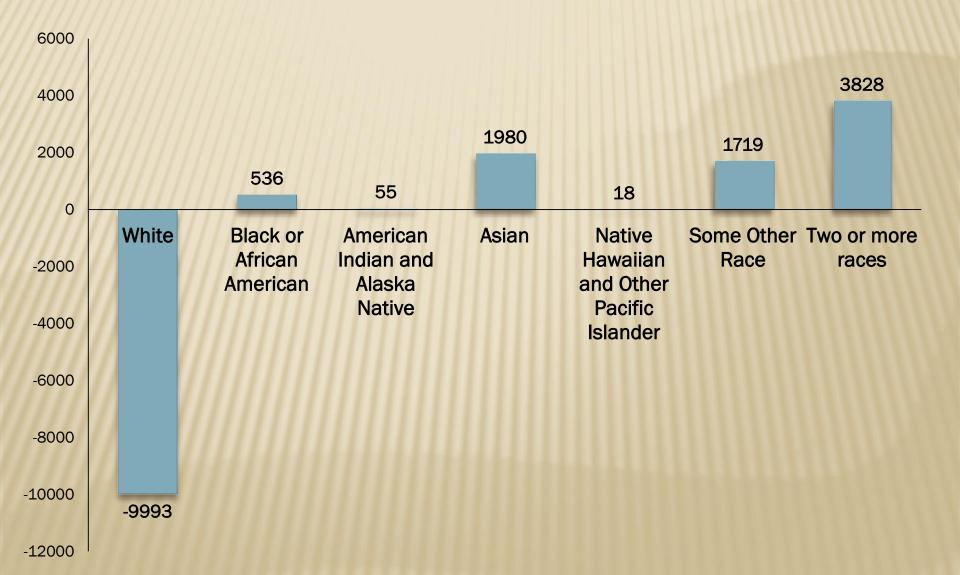
### **DWELLING UNIT DENSITY 2020**



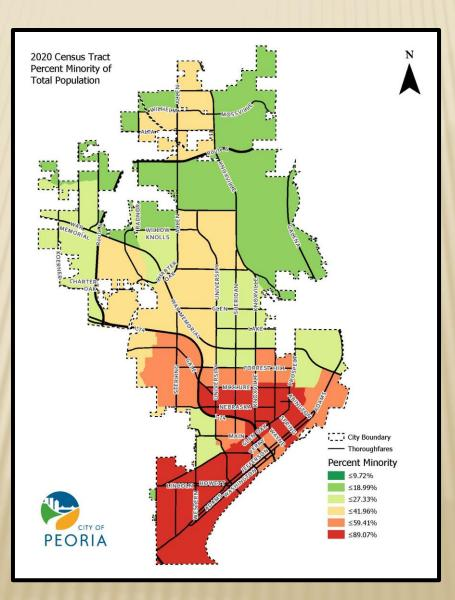
# **RACIAL DISTRIBUTION 2010 - 2020**



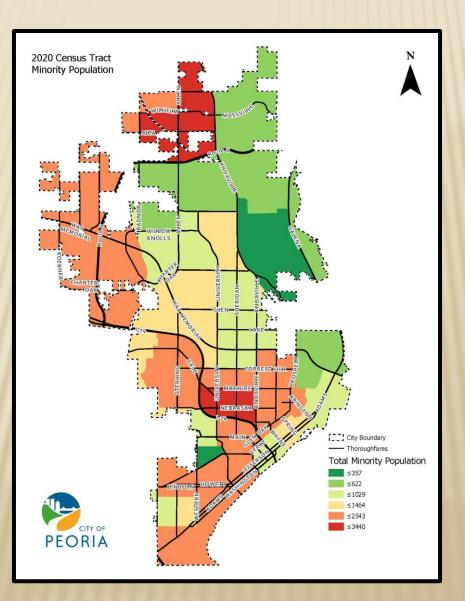
## **CHANGE IN RACIAL COMPOSITION 2020**



#### **RACIAL DISTRIBUTION 2020**



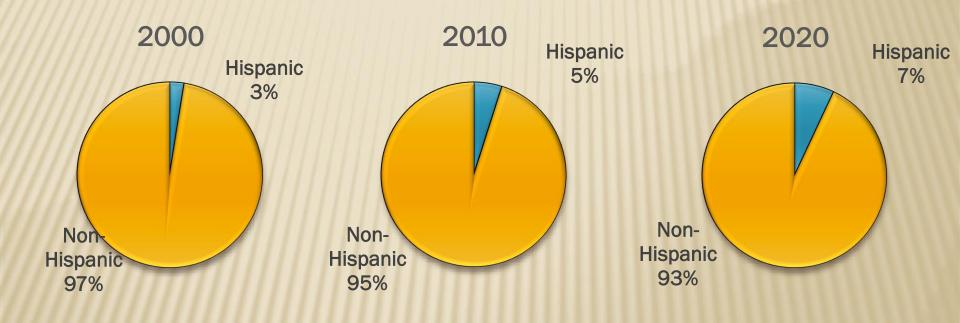
#### **RACIAL DISTRIBUTION 2020**



#### **CHANGE IN HISPANIC POPULATION 00 - 20**



## **ETHNIC DISTRIBUTION 2000 - 2020**



## WHAT IS STILL TO BE RELEASED?

#### × Economic Data

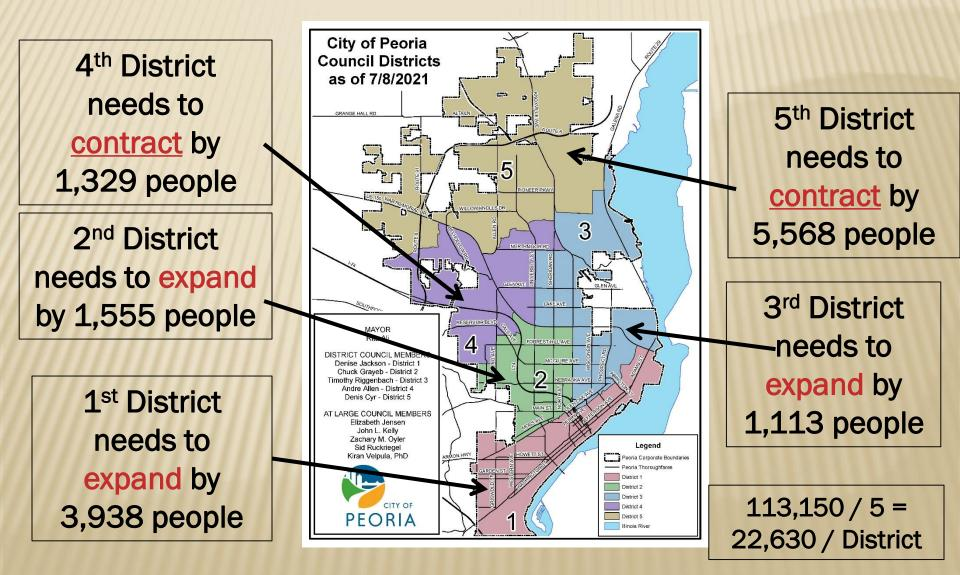
- + Income
- + Poverty
- Education Data
  - + College degrees
  - + Less than high school diploma
- **x** Housing Data
  - + Housing values
  - + Housing Tenure
  - + Group Quarters
- City Census Reports

## **HOW THE DATA IS USED**

#### × Public Sector

- + Formula grant and revenue funds
- + Strategic planning & analysis
- + Resource allocation
- + Political district boundaries
- + School enrollment boundaries
- Private Sector
  - + Business market analysis
  - + Site location studies
  - + Labor supply analysis

## **COUNCIL DISTRICT BOUNDARY PROJECT**



# **QUESTIONS?**