#### AN ORDINANCE PROVIDING FOR THE TRANSFER OF A PORTION OF THE INFIELD RAMPS BETWEEN WAR MEMORIAL DRIVE AND ADAMS STREET FROM THE MUNICIPAL STREET SYSTEM TO THE STATE OF ILLINOIS HIGHWAY SYSTEM

WHEREAS the State of Illinois notified the City of Peoria of these properties that did not transfer in the 1940s due to an error and requested that the City of Peoria transfer these properties. See attached for location maps and legal descriptions.

NOW THEREFORE BE IT ORDAINED by the City Council of the City of Peoria that Parcel ID Number (PIN) 1435131001 and 1435131002 be added to the State of Illinois Highway System.

BE IT FURTHER RESOLVED, that the City Clerk is directed to forward a certified copy of this Ordinance to the State of Illinois through its Regional Engineer's office at Peoria, Illinois.

ADOPTED BY THE CITY COUNCIL OF THE CITY OF PEORIA, ILLINOIS THIS \_\_\_\_\_ day of \_\_\_\_\_, 2021.

ATTEST:

Mayor

City Clerk

EXAMINED AND APPROVED:

Interim Corporation Counsel

Addendum #1

Peoria

County

## Millinois Department of Transportation

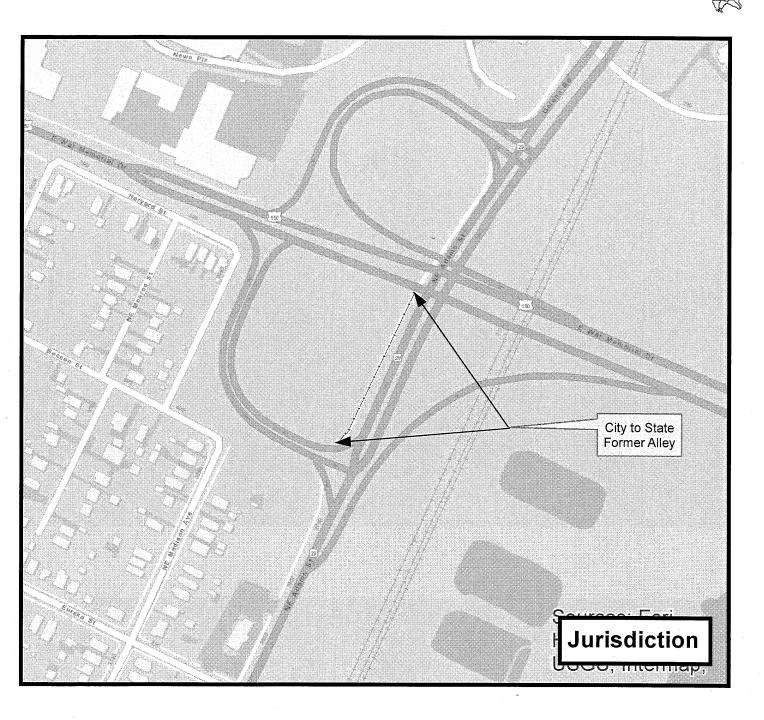
# Jurisdictional Transfer

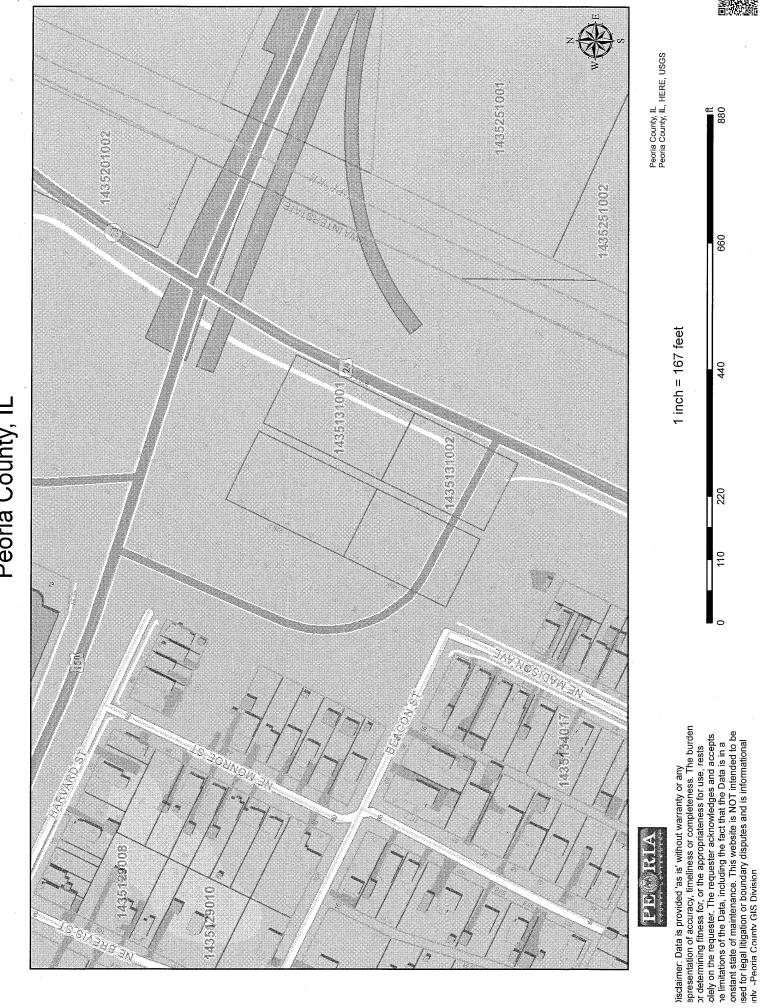
STATE OF ILLINOIS



Ramps A & B from EB US 150 to IL 29, including the infield, in it's entirety.

Parcel Map from Peoria County GIS Attached





Peoria County, IL

vugust 19, 2021

Address	
Route	FAP Route 317 (US 150)
County	Peoria
Job No.	R-94-003-16
Parcel No.	4ADH012
P.I.N. No.	14-35-131-001
Section	(15B)BR
Contract No.	68B46
Catalog No.	034923-00

Citv of Peoria

Owner

Prepared by & Return to: Illinois Department of Transportation ATTN: Bureau of Land Acquisition 401 Main Street Peoria, Illinois 61602-1111

### WARRANTY DEED (Governmental Entity) (Non-Freeway)

City of Peoria, a governmental entity organized and existing under the laws of Illinois and duly authorized to do business in Illinois, in consideration of the sum of Dollars (\$), receipt of which is hereby acknowledged, and pursuant to the provisions of 50 ILCS 605/4, grants, conveys, and warrants to the People of the State of Illinois, Department of Transportation, (Grantee), the following described real estate in , Illinois

A part of Lots 1 through 10 and the Alley in Block 1 of Washington Heights Extended to the Village of Averyville (Now City of Peoria), according to the plat thereof recorded December 1, 1890, in Book C, page 19, in the Peoria County Recorder's Office, and lying in the Northwest Quarter of Section 35, Township 9 North, Range 8 East of the Fourth Principal Meridian, in the City of Peoria, Illinois, described as follows, using bearings referenced to Illinois State Plane Coordinate System, West Zone, NAD 83 (2011):

Beginning at the southeasterly corner of Lot 5 in Block 1; thence North 63 degrees 04 minutes 04 seconds West, 280.00 feet to the southwesterly corner of Lot 6 in said Block; thence North 25 degrees 37 minutes 14 seconds East, 228.20 feet to the northwesterly corner of Lot 10 in said Block; thence South 63 degrees 32 minutes 18 seconds East, 279.96 feet to the northeasterly corner of Lot 1 in said Block; thence South 25 degrees 37 minutes 14 seconds West, 230.50 feet to the Point of Beginning.

The said tract of land contains 64,201 square feet, more or less, or 1.474 acre, more or less.

The said Real Estate being also shown by the plat hereto attached and made a part hereof.

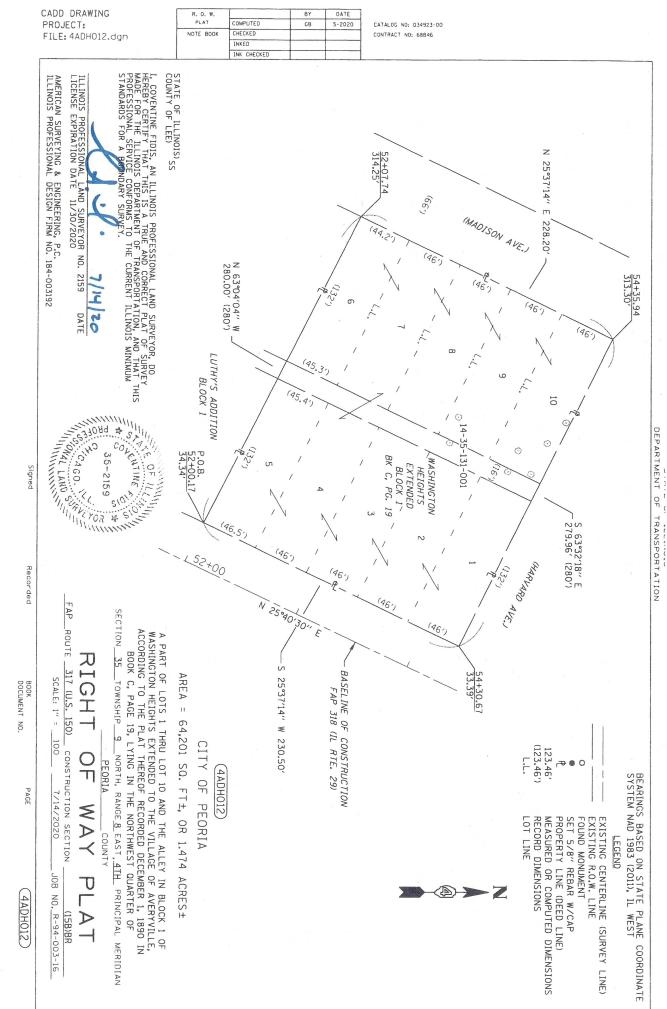
Grantor, without limiting the interest above granted and conveyed, acknowledges that upon payment of the agreed consideration, all claims arising out of the above acquisition have been settled, including without limitation, any diminution in value to any remaining property of the Grantor caused by the opening, improving and using the premises for highway purposes. This acknowledgment does not waive any claim for trespass or negligence against the Grantee or Grantee's agents which may cause damage to the Grantor's remaining property.

Name of Governmental Entity         By:	ay of, 2020.	day of	Dated this
By:		•	
By:	Name of Governmental Entity		
ATTEST: Signature By:			
By:	Signature		
By:			ATTEST:
Signature         Print Name and Title         State of         )       )         )       ) ss         County of       )         This instrument was acknowledged before me on	Print Name and Title		
Print Name and Title State of ) ) County of ) This instrument was acknowledged before me on, 2020, to, as, as, a governmental of, as, a governmental organized and existing under the laws of Illinois.		nature	By:Sig
State of ) ) County of ) This instrument was acknowledged before me on, 2020, b , as, as, a governmental of of, a governmental of		hataro -	Cigi
) ) ) ss County of ) ) This instrument was acknowledged before me on, 2020, b , as, as, a governmental of, a governmental organized and existing under the laws of Illinois.	<del></del>	ie and Title	Print Nam
) ) ) ss County of ) This instrument was acknowledged before me on, 2020, b , as, as, a governmental of, a governmental organized and existing under the laws of Illinois.			State of
County of	· )	. )	)
, as, as, as, as, a governmental organized and existing under the laws of Illinois.	) SS )	) SS )	County of
, as, as, as, as, a governmental organized and existing under the laws of Illinois.	wledged before me on , 2020, by	vas acknowledged be	This instrument w
and, as, a governmental, a governmental			
of, a governmental organized and existing under the laws of Illinois.			and
organized and existing under the laws of Illinois.			
SEAL)			organized and existing
SEAL)			
Notary Public	Notary Public		SLAL)
My Commission Expires:			

Buyer, Seller or Representative

4ADH012

Date



% OF NAL C T D S N

Owner Address City of Peoria

Route FAP Route 317 (US 150) County Peoria Job No. R-94-003-16 Parcel No. 4ADH011 P.I.N. No. 14-35-131-002 Section (15B)BR Contract No: 68B46 Catalog No. 034923-00

Prepared by & Return to: Illinois Department of Transportation ATTN: Bureau of Land Acquisition 401 Main Street Peoria, Illinois 61602-1111

### WARRANTY DEED (Governmental Entity) (Non-Freeway)

City of Peoria, a governmental entity organized and existing under the laws of Illinois and duly authorized to do business in Illinois, in consideration of the sum of Dollars (\$), receipt of which is hereby acknowledged, and pursuant to the provisions of 50 ILCS 605/4, grants, conveys, and warrants to the People of the State of Illinois, Department of Transportation, (Grantee), the following described real estate in , Illinois

A part of Lots 1 through 10 and the Alley in Block 1 of Luthy's Addition to the Village of Averyville (Now City of Peoria), according to the plat thereof recorded December 22, 1892, in Book C, page 66, in the Peoria County Recorder's Office, and lying in the Northwest Quarter of Section 35, Township 9 North, Range 8 East of the Fourth Principal Meridian, in the City of Peoria, Illinois, described as follows, using bearings referenced to Illinois State Plane Coordinate System, West Zone, NAD 83 (2011):

Beginning at the southwesterly corner of Lot 5 in said Block 1, thence North 25 degrees 37 minutes 14 seconds East, 200.00 feet to the northwesterly corner of Lot 1 in said Block; thence South 63 degrees 04 minutes 04 seconds East, 280.00 feet to the northeasterly corner of Lot 10 in said Block; thence South 25 degrees 37 minutes 14 seconds West, 200.00 feet to the southeasterly corner of Lot 6 in said Block; thence North 63 degrees 04 minutes 04 seconds West, 280.00 feet to the Point of Beginning.

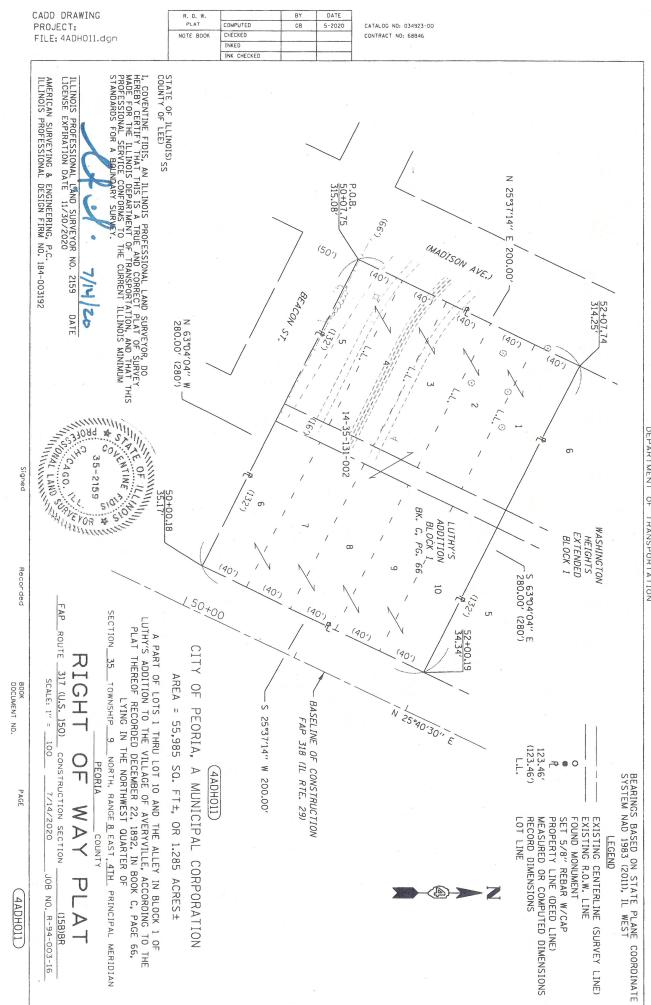
The said tract of land contains 55,985 square feet, more or less, or 1.285 acre, more or less.

The said Real Estate being also shown by the plat hereto attached and made a part hereof.

Grantor, without limiting the interest above granted and conveyed, acknowledges that upon payment of the agreed consideration, all claims arising out of the above acquisition have been settled, including without limitation, any diminution in value to any remaining property of the Grantor caused by the opening, improving and using the premises for highway purposes. This acknowledgment does not waive any claim for trespass or negligence against the Grantee or Grantee's agents which may cause damage to the Grantor's remaining property.

Dated this day of	<u>,</u> 2020.
	Name of Governmental Entity
	By:
	Signature
ATTEST:	
	Print Name and Title
By: Signature	<u> </u>
Oignature	
Print Name and Title	
State of	
) ) SS	
County of	
This instrument was acknowledged before	fore me on, 2020, by
•	, as , as
organized and existing under the laws of Illing	10IS.
(SEAL)	
	Notary Public
	My Commission Expires:
Exempt under 35 ILCS 200/31-45(b), Real E	Estate Transfer Tay Law
Date	Buyer, Seller or Representative

<u>4ADH011</u>



Z % OF 0

DEPARTMENT OF TRANSPORTATION